

Doc# 2219242008 Fee \$88,00

RHSP FEE:\$9.00 RPRF FEE: \$1.00 KAREN A. YARBROUGH COOK COUNTY CLERK DATE: 07/11/2022 10:04 AM PG: 1 OF 47

• -:

..

RY RY This document prepared by and when recorded return to: Sweta Shah Assistant Corporation Counsel Office of Corporation Counsel 121 North LaSalle Street, Room 600 Chicago, Illinois 60602

41070546 (9 OF16)

#### DONATIONS TAX CREDIT REGULATORY ACREEMENT

THIS DONATIONS TAX CREDIT REGULATORY AGREEMENT, dated as of July 1, 2022 (this "Regulatory Agreement"), by and between the City of Chicago, Minois (the "City"), an Illinois municipal corporation, by and through its Department of Housing ("DOH"), Housing Opportunity Development Corporation, an Illinois not-for-profit corporation (the "Sponsor"), and The Chicago Lighthouse Residences 4, LLC, an Illinois limited liability company (the "Owner").

#### RECITALS

WHEREAS, DOH is an executive department of the City established pursuant to the Municipal Code of Chicago, which supervises and coordinates the formulation and execution of projects and programs creating safe, decent and affordable housing for residents of the City; and

WHEREAS, DOH is an Agency for purposes of allocating affordable housing tax credits pursuant to Section 7.28 of the Illinois Housing Development Act, 20 ILCS 3805/1 et seq., as amended (the "Act") and the Act's implementing regulations, 47 Ill. Adm. Code 355 et seq., as amended (the "Regulations"); and

WHEREAS, the Sponsor received from DOH, pursuant to the Act and the Regulations, on the reservation date identified on <u>Schedule 2</u> hereto, a reservation of affordable housing tax credits in the amount described on <u>Schedule 2</u> hereto (the "Tax Credits") in connection with donations to be used in the acquisition and/or construction of a multi-family rental housing development located within the City and further described on <u>Schedule 2</u> hereto (the "Project"); and

WHER CAS, The Chicago Lighthouse for People Who Are Blind or Visually Impaired, an Illinois not-for-profit corporation ("Lighthouse"), has donated to Sponsor the fee simple interest in certain real estate (the "Property," as legally described on Schedule 1 hereof), upon a portion of which the Project will be constructed and located, pursuant to Section 355.306 of the Regulations. The difference between the as-is market rate value of the Property and the discounted price of the Property constitutes the value of the "Donation." Lighthouse will lend or contribute the proceeds of the Donation to the Owner and Sponsor will convey title to the Property to an affiliate of Lighthouse who will then convey the Property to the Owner; and

WHEREAS, the Project is owned solely by the Owner; and

WHEREAS, the Project may qualify for fax Credits under Section 7.28 of the Act, provided that all applicable requirements under said Section 7.28 are satisfied, including (without limitation) the execution and recording of a regulatory agreement pursuant to Section 7.28(f) of the Act; and

WHEREAS, in order to comply with the requirements of Section 7.28 of the Act, and the Regulations, the Sponsor and the Owner have agreed to execute this Regulatory Agreement with the City governing the use of the Project;

**NOW, THEREFORE**, in consideration of the mutual promises and coverants hereinafter set forth, and of other valuable consideration, the Sponsor, the Owner and the City each agree as follows:

#### SECTION 1. DEFINITIONS AND INTERPRETATIONS.

Additional definitions on <u>Schedule 2</u> hereto are hereby incorporated in this <u>Section 1</u> by reference. The following terms shall have the respective meaning assigned to them in this <u>Section 1</u>, unless the context in which they are used clearly requires otherwise:

"Annual Owner's and Sponsor's Certification" shall mean the report from the Owner and the Sponsor in substantially the form set forth in <u>Schedule 3</u> attached hereto and hereby made a part hereof, as the same may be amended from time to time.

"Business Day" shall mean a day on which banks in the City of Chicago, Illinois are not authorized or required to remain closed and which shall not be a public holiday under the laws of the State or any ordinance or resolution of the City.

"City" shall mean the City of Chicago, Illinois, an Illinois municipal corporation, and its successors and assigns.

"Compliance Period" shall mean the period of 10 years beginning on the date a certificate of occupancy is issued by the City for the Project.

"DOH" shall mean the Department of Housing of the City, and any successor to said Department.

"Donation" shall have the meaning given to such term in the recitals hereof.

"Eligible Units" shall mean those units in the Project which will be occupied by or available for occupancy to Low-Income Households.

"First Reporting Date" shall mean October 1 of the first year of the Compliance Period.

"Foreclosure Date" shall mean the date of the transfer of the Project (a) by foreclosure of a mortgage thereon or (b) by an instrument in Keu of foreclosure of a mortgage thereon.

"General Contractor" shall mean McShane Ashlaer Joint Venture, an Illinois general partnership.

"General Operating Support" shall have the meaning given to such term in the Regulations.

"Household" shall mean and include an individual, a group of unrelated individuals or a family, in each case residing in one dwelling unit.

"HUD" shall mean the United States Department of Housing and Urban Development, and its successors and assigns.

"Imputed Income Limitation" shall mean, for each Eligible Unit, the Income Limit which would apply to the Household occupying such Eligible Unit if the number of individuals in the Household were as follows: (a) in the case of an Eligible Unit which does not have a separate bedroom, one individual; and (b) in the case of an Eligible Unit which has one or more separate bedrooms, 1.5 individuals for each separate bedroom.

"Income Limit" shall mean 60 percent of the Chicago-area median income, adjusted for Household size, as such adjusted income and Chicago-area median income are determined from

time to time by HUD for purposes of Section 8 of the United States Housing Act of 1937 (42 USC 1437), and thereafter such income limits shall apply to this definition.

"Last Reporting Date" shall mean the first October 1 following the end of the Compliance Period.

"Low-Income Households" shall mean and include Households whose adjusted annual income does not exceed the Income Limit.

"Material Participation" shall have the meaning given to such term in the Regulations.

"Owner" shall mean Chicago Lighthouse Residences 4, LLC, an Illinois limited liability company, and a (a) w subsequent time of reference, the Person or Persons, if any, who shall succeed to the legal or beneficial ownership of all or any part of the Project.

"Persons" shall mean natural persons, firms, partnerships, associations, corporations, limited liability companies, trasts and public bodies.

"Project Term" shall mean he number of years during which the Project must comply with this Regulatory Agreement. The Project Term shall begin on the Closing Date and shall terminate, except as provided in <u>Section</u>. 2.10 and <u>16</u> hereof, as of the Termination Date.

"Regulations" shall mean Illinois Adm.nistrative Rule, Title 47, Part 355, and any successor regulations under the Act.

"Regulatory Agreement" shall mean this Regulatory Agreement, as supplemented, amended and restated from time to time.

"Sponsor" shall mean Housing Opportunities Development Corporation, an Illinois notfor-profit corporation, and its successors and assigns.

"State" shall mean the State of Illinois.

"Technical Assistance" shall have the meaning given to such term in the Regulations.

"Tenant Certification" shall mean the certification of the tenant(s) in each Eligible Unit with respect to annual Household income on such form as may be acceptable to the City.

"Termination Date" shall mean the earlier to occur of (a) a Foreclosure Date or (b) the tenth anniversary of the first date of the Compliance Period; provided, however, that the "Termination Date" shall not mean a Foreclosure Date if the City determines that such transfer of title to the Project by foreclosure or an instrument in lieu of foreclosure is part of an arrangement with the Owner a purpose of which is to terminate the restrictions set forth herein.

4

"Very Low-Income Households" shall mean and include Households whose adjusted annual income does not exceed 50 percent of the Chicago-area median income, adjusted for Household size, as such adjusted income and Chicago-area median income are determined from time to time by HUD for purposes of Section 8 of the United States Housing Act of 1937 (42 USC 1437), and thereafter such income limits shall apply to this definition.

### SECTION 2. OWNER'S REPRESENTATIONS, WARRANTIES AND COVENANTS.

The Owner hereby represents, warrants, covenants and agrees as follows:

2.1 The Owner shall be subject to, obey and adhere to any and all federal, state and local laws, statutes, ord-nances, rules, regulations and executive orders as are now or may be in effect during the Project Term which may be applicable to the Owner or the Project.

2.2 The Project is being acquired and constructed for the purpose of providing residential rental property, and the Owner shall own, manage and operate the Project as residential rental units and facilities functionally related and incidental thereto.

2.3 The Project consists of residential units, together with facilities functionally related and incidental thereto, and which units are similar in quality and type of construction and amenities.

2.4 None of the units in the Project shall at any time be used on a transient basis, and neither the Project nor any portion thereof shall ever be used as a hotel, motel, dormitory, fraternity house, sorority house, rooming house, hospital, nursing home, sanitarium, rest home or trailer park or court.

2.5 All of the Eligible Units shall be occupied or available for occupancy by Low-Income Households.

2.6 Prior to the Termination Date, the rent (including tenant-paid heat) charged each month for any Eligible Unit shall not exceed at any time 30 percent of the Imputed income Limitation applicable to such Eligible Unit.

2.7 (a) The Owner shall include in leases for all Eligible Units provisions which authorize the Owner to immediately terminate the tenancy of any tenant who misrepresented any fact material to the tenant's qualification as a Low-Income Household.

(b) The Owner shall not evict or terminate the tenancy of any tenant of an Eligible Unit other than for good cause.

2.8 All tenant lists, applications and waiting lists relating to the Project shall at all times be kept separate and identifiable from any other business of the Owner which is unrelated to the Project, shall be maintained, as required by the City, in a reasonable condition for proper audit

and subject to examination and copying during business hours by representatives of the City. If the Owner employs a management agent for the Project, the Owner shall require such agent to comply with the requirements of this Regulatory Agreement and shall include such requirements in any and all management agreements or contracts entered into with respect to the Project.

2.9 All tenant leases shall be written, shall be in conformity with all applicable laws, including without limitation the City of Chicago Residential Landlord and Tenant Ordinance, and, with respect to Eligible Units, shall contain clauses, <u>inter alia</u>, wherein each individual lessee: (i) certifies the accuracy of the statements made in the Tenant Certification and (ii) agrees that the Household income and other eligibility requirements shall be deemed substantial and material obligations of his/her tenancy, that he/she will comply with all requests for information with respect thezeto from the Owner or the City, and that the failure to provide accurate information in the Tenant Certification or refusal to comply with a request for information with respect thereto shall be deemed a substantial violation of an obligation of his/her tenancy.

2.10 (a) The Owner shall obtain and keep records on an annual basis during the Compliance Period and retain sech records for a period of at least 7 years after the end of the Compliance Period. The owner is required to keep records for the Project showing the following:

- (i) The total number of residencial rental units in the Project including the number of bedrooms and the size, in square feet, of each residential rental unit;
- (ii) The percentage of residential rental upits in the Project that are low-income units;
- (iii) The rent charged on each residential rental unit in the Project including any utility allowances;
- (iv) The number of occupants in each low-income unit, if the rent is determined by the number of occupants in each unit;
- (v) The low-income unit vacancies in the Project and information may shows when, and to whom, the next available units were rented;
- (vi) The completed rental application, including certification of assets and disposal of assets, if applicable;
- (vii) The completed lease and all lease addenda for each qualified low-income unit;
- (viii) The annual income certification of each tenant in a qualified low-income unit; and
- (ix) Documentation supporting each income certification submitted by a tenant in a qualified low-income unit.

This covenant shall survive beyond the Termination Date (if such date is not also a Foreclosure Date), but shall terminate as of a Foreclosure Date.

(b) The Owner shall obtain and maintain on file during the Project Term a Tenant Certification with respect to each and every individual, group of unrelated individuals or Family who is intended to be a tenant in the Eligible Units, signed by the tenant or tenants (i.e., the individual or individuals whose name or names appear on the lease) and obtained by the Owner (a) prior to such tenant or tenants occupying the unit or signing a lease with respect thereto, and (b) thereafter at least annually so long as such individual, individuals or Family remain as tenants in the Eligible Units.

2.11 The Owner agrees that it will take any and all actions required by the City to substantiate the Owner's compliance with the restrictions set forth herein, including, but not limited to, submixing to the City an Annual Owner's and Sponsor's Certification executed by the Owner commencing on the First Reporting Date and on each October 1 thereafter through and including the Last Reporting Date. This covenant shall survive beyond the Termination Date (if such date is not also a Foreclosure Date), but shall terminate as of a Foreclosure Date.

2.12 The Owner shall provide to the City a tenant profile (in the form provided to the Owner by DOH or, in the sole discretion of DOH, in such other form as shall be acceptable to DOH) for each Eligible Unit within 30 cays after such unit is leased to such tenant(s).

2.13 The Owner shall notify the City of the occurrence of any event of which the Owner has notice and which event would violate any of the provisions of this Regulatory Agreement.

2.14 The Owner is not a primarily religious entity and the Project will be used solely for secular purposes.

2.15 The Owner agrees that it will pay any reasonable fee which the City may hereafter assess in its sole discretion and in compliance with the Regulations to underwrite the costs of monitoring activities performed by the City in connection with the Tax Credits allocated for the Project.

2.16 The Owner has not and shall not execute any other agreement with provisions contradictory to, or in opposition to, the provisions hereof.

2.17 Except as otherwise disclosed to the City in writing, all of the statements, representations and warranties of the Owner contained in any document submitted by the Owner to the City in connection with the Project remain true and in effect as of the date hereof.

2.18 The Owner shall inform DOH of the date the Project receives a certificate of occupancy from the City, within 60 days following the date of the receipt by the Owner of such certificate of occupancy.

SECTION 3. SPONSOR'S REPRESENTATIONS, WARRANTIES AND COVENANTS.

The Sponsor hereby represents, warrants, covenants and agrees as follows:

3.1 The Sponsor qualifies as a "sponsor" under Section 7.28 of the Act and under the Regulations.

3.2 The Sponsor will have a Material Participation in the development and operation of the Project throughout the Compliance Period as required by the Regulations.

3.3 The Sponsor and the Project will be in full compliance with the requirements of Section 7.28 of the Act and the Regulations during the Compliance Period.

3.4 The Sponsor will notify the City promptly if the Sponsor hereafter receives any future donations under the Act in connection with the Project.

3.5 The value of the Property has been determined by a current independent appraisal done by a State-licensed appraiser.

#### SECTION 4. RELIANCE.

The City, the Sponsor and the Owner hereby recognize and agree that the representations and covenants set forth herein made by the City, the Sponsor and the Owner, respectively, may be relied upon by the Owner, the Sponsor and the City, respectively. In performing its duties and obligations hereunder, the City may rely upon statements and certificates of the Owner, the Sponsor, Low-Income Households and Very Low-Income Households and upon audits of the books and records of the Sponsor and/or the Owner pertaining to occupancy of the Project. In addition, the City may consult with counsel and the opinion of such counsel shall be evidence that such action or failure to act by the City was in good faith and in conformity with such opinion. The City, the Sponsor and the Owner agree that it is the Owner's responsibility to determine that each potential tenant for an Eligible Unit qualifies as a Low-Income Household and/or Very Low-Income Household, and that in making each such determination, the Owner shall exercise due diligence.

### SECTION 5. NO SALE OR TRANSFER OF THE PROJECT OR CARNGE IN OWNERSHIP STRUCTURE.

5.1 Except for the Permitted Encumbrances, the Owner hereby covenants and agrees that, in consideration for the Tax Credits, the Owner shall not sell, transfer or otherwise dispose of all or any portion of the Project (including without limitation, a transfer by assignment of any beneficial interest under a land trust), at any time during the Project Term, without the prior written approval of the City, which may be granted or withheld in its sole discretion.

5.2 (a) The Owner and the Sponsor hereby covenant and agree that the ownership structure of the Owner shall not be materially changed, at any time during the Project Term,

without the prior written approval of the City, which may be granted or withheld in its sole discretion.

Notwithstanding the foregoing, the City shall not unreasonably withhold its consent to the replacement and/or addition of a managing member of the Owner pursuant to the terms of Owner's Operating Agreement and to the extent the City so consents, it shall not be considered a prohibited transfer hereunder. Further, no consent by the City shall be required for the withdrawal, replacement and/or addition of any of the Owner's members or of any such member's members (or any other ownership interests in and to said members), and the same shall not constitute a prohibited transfer hereunder.

(b) The City consents to the Permitted Encumbrances.

#### SECTION 6. TERM.

6.1 This Regulatory Agreement shall become effective upon its execution and delivery. Subject to <u>Sections 2.10</u> and <u>16</u> hereof, this Regulatory Agreement shall remain in full force and effect for a term equal to the Project Term, it being expressly agreed and understood that the provisions hereof are intended to survive throughout the Project Term.

#### SECTION 7. ENFORCEMENT

7.1 If a violation of any of the foregoing representations or covenants occurs or is attempted, and such occurrence or attempt is uncerrented for a period of 30 days after notice thereof from the City to the Owner and the Sponsor (provided, however, that if any such occurrence or attempt cannot reasonably be cured within said 30-day period and if the Owner and/or the Sponsor shall have commenced to cure such occurrence or attempt within said 30-day period and shall thereafter continue diligently to effect such cure, then said 30-day period shall be extended to 60 days upon written request from the Owner or the Sponsor to the City delivered during such 30-day period, and upon further written request from the Owner and/or the Sponsor to the City delivered during such 60-day period, said 60-day period shall be extended to 90 days), the City will thereby be damaged in the failure to provide the benefit of affordable housing to residents of Chicago to the degree stipulated in this Section. Therefore, in such a case of non-compliance, it is agreed that an amount equal to the sale proceeds of the Tax Credits allocated by the City to the Sponsor in connection with the Project shall be surrendered by the Owner to the City as liquidated damages, and not as a penalty.

7.2 If a violation of any of the foregoing representations or covenants occurs or is attempted, and such occurrence or attempt is uncorrected for a period of 30 days after notice thereof from the City to the Owner and the Sponsor (provided, however, that if any such occurrence or attempt cannot reasonably be cured within said 30-day period and if the Owner and/or the Sponsor shall have commenced to cure such occurrence or attempt within said 30-day period and shall thereafter continue diligently to effect such cure, then said 30-day period shall be extended to 60 days upon written request from the Owner or the Sponsor to the City delivered during such 30-day period, and upon further written request from the Owner and/or the Sponsor to the Sponsor

to the City delivered during such 60-day period, said 60-day period shall be extended to 90 days), the City and its successors and assigns, without regard to whether the City or its successors and assigns is an owner of any land or interest therein to which these covenants relate, may institute and prosecute any proceeding at law or in equity to abate, prevent or enjoin any such violation or attempted violation or to compel specific performance by the Owner and/or the Sponsor of their respective obligations hereunder. No delay in enforcing the provisions hereof as to any breach or violation shall impair, damage or waive the right of any party entitled to enforce the provisions hereof or to obtain relief against or recovery for the continuation or repetition of such breach or violations or any similar breach or violation hereof at any later time.

7.3 All fees, costs and expenses of the City incurred in taking any action pursuant to this <u>Section 7</u> shall be the sole responsibility of the Owner and the Sponsor.

7.4 The Gweer and the Sponsor further specifically acknowledge that the beneficiaries of the Owner's and the Sponsor's obligations hereunder cannot be adequately compensated by monetary damages in the event of any breach or violation of any of the foregoing representations or covenants.

#### SECTION 8. RECORDING AND FILING.

The Owner shall cause this Regulatory Agreement and all amendments and supplements hereto to be recorded and filed in the conveyance and real property records of the county in which the Project is located and in such other places as the City may reasonably request. The Owner shall pay all fees and charges incurred in connection with any such recording. Upon recording, the Owner shall immediately transmit to die City an executed original of this Regulatory Agreement showing the date and recording number of record.

#### SECTION 9. COVENANTS TO RUN WITH THE LAND.

The Owner hereby subjects the Project to the covenants, reservations and restrictions set forth in this Regulatory Agreement. The City, the Sponsor and the Owner hereby declare their express intent that the covenants, reservations and restrictions set forth herein shall, throughout the Project Term, be deemed covenants, reservations and restrictions running widh the land to the extent permitted by law, and shall pass to and be binding upon the Owner's successors in title to the Project throughout the Project Term. The Owner hereby covenants to include the requirements and restrictions contained in this Regulatory Agreement in any documents transferring any interest in the Project to another Person in order that such transferee has notice of, and is bound by, such restrictions, and to obtain from any transferee the agreement to be bound by and comply with the requirements set forth in this Regulatory Agreement; provided, however, that each and every contract, deed, mortgage or other instrument hereafter executed covering or conveying the Project or any portion thereof or interest therein (including, without limitation, any transfer of a beneficial interest in a land trust or a portion thereof) shall conclusively be held to have been executed, delivered and accepted subject to such covenants, reservations and restrictions, regardless of whether such covenants, reservations and restrictions are set forth in such contract, deed or other instrument.

2219242008 Page: 11 of 47

# **UNOFFICIAL COPY**

#### SECTION 10. GOVERNING LAW.

This Regulatory Agreement shall be construed in accordance with and governed by the internal laws of the State without regard to its conflict of laws principles, and, where applicable, the laws of the United States of America.

#### SECTION 11. AMENDMENTS.

This Regulatory Agreement shall be amended only by a written instrument executed by the parties hereto or their successors in title, and duly recorded in the real property records of the county in which the Project is located. The Sponsor and the Owner hereby expressly agree to enter into all an endments hereto which, in the opinion of the City, are reasonably necessary or desirable for main aining compliance under Section 7.28 of the Act.

#### SECTION 12. NOTICE.

Unless otherwise specifica, any notice, demand or request required hereunder shall be given in writing at the addresses see forth below, by any of the following means: (a) personal service; (b) electronic communications, whether by telex, telegram or telecopy; (c) overnight courier, receipt requested; (d) registered or cortified mail, return receipt requested; or (e) electronic communications.

IF TO CITY:	City of Chicago, Ill.ncis Department of Housing City Hall, Room 1000 Chicago, Illinois 60602 Attention: Commissioner
WITH COPIES TO:	Office of the Corporation Counsel City Hall, Room 600 121 North LaSalle Street Chicago, Illinois 60602 Attention: Finance & Economic Development Division
IF TO OWNER:	As specified on <u>Schedule 2</u> hereto.
IF TO SPONSOR:	As specified on Schedule 2 hereto.

Such addresses may be changed by notice to the other parties given in the same manner provided above. Any notice, demand or request sent pursuant to either clause (a) or (b) above shall be deemed received upon such personal service or upon dispatch by electronic means with confirmation of receipt. Any notice, demand or request sent pursuant to clause (c) above shall be deemed received on the Business Day immediately following deposit with the overnight courier,

and any notice, demand or request sent pursuant to clause (d) above shall be deemed received two Business Days following deposit in the mail.

#### SECTION 13. SEVERABILITY.

If any provision of this Regulatory Agreement shall be invalid, illegal or unenforceable, the validity, legality and enforceability of the remaining provisions hereof shall not in any way be affected or impaired thereby.

#### SECTION 14. COUNTERPARTS.

This Kegulatory Agreement may be executed in any number of counterparts, each of which shall constitute an original, but all of which, taken together, shall constitute one and the same Regulatory Agreement.

#### SECTION 15. LEFECTIVE DATE.

For purposes of Section 7.28 of the Act, this Regulatory Agreement shall be deemed to be in effect as of the date first set forth above.

#### SECTION 16. RIGHT TO INSPECT.

(a) The Owner agrees that the City shall have the right to perform an on-site inspection of the Project and to inspect, examine and copy the accords maintained by the Owner or its agent in connection with the Project, upon 30 days' prior native by the City to the Owner, at least annually during each year of the longer of the Project Term or the Compliance Period. Notwithstanding the foregoing sentence, the provisions of this <u>Section 16(a)</u> shall terminate as of a Foreclosure Date.

(b) The Sponsor agrees that the City shall have the right to inspect, examine and copy the records maintained by the Sponsor in connection with the Project, upon 36 days' prior notice by the City to the Sponsor, at least annually during each year of the longer of the Project Term or the Compliance Period. Notwithstanding the foregoing sentence, the provision: cothis Section <u>16(b)</u> shall terminate as of a Foreclosure Date.

#### SECTION 17. NO THIRD PARTY BENEFITS.

This Regulatory Agreement is made for the sole benefit of the City, the Sponsor and the Owner and their respective successors and assigns and no other party shall have any legal interest of any kind hereunder or by reason of this Regulatory Agreement. Whether or not the City elects to employ any or all of the rights, powers or remedies available to it hereunder, the City shall have no obligation or liability of any kind to any third party by reason of this Regulatory Agreement or otherwise in connection herewith.

#### SECTION 18. REFERENCES TO STATUTES, ETC.

All references herein to statutes, regulations, rules, executive orders, ordinances, resolutions, rulings, notices or circulars issued by any governmental body shall be deemed to include any and all amendments, supplements and restatements from time to time to or of such statutes, regulations, rules, executive orders, ordinances, resolutions, rulings, notices and circulars.

#### SECTION 19. NON LIABILITY OF PUBLIC OFFICIALS

No official, employee or agent of the City shall be charged personally by the Sponsor or the Owner, or by any assignee of the Sponsor or the Owner, with any liability or expenses of defense or shall be held personally liable to the Sponsor or the Owner, under any terms or provisions of this Agreement because of the City's execution or attempted execution hereof or because of any breach pereof.

#### SECTION 20. SUBORDINATION TO SENIOR LOAN DOCUMENTS

This Regulatory Agreemen is subject and subordinate in each and every respect to any and all rights created by the Senior Lean Documents (as such term is defined in the Mortgage).

ojec Docun Clarks Office

2219242008 Page: 14 of 47

### **UNOFFICIAL COPY**

IN WITNESS WHEREOF, the City, the Sponsor and the Owner have executed, by their duly authorized representatives, this Regulatory Agreement as of the date first written hereinabove.

> CITY OF CHICAGO, an Illinois municipal corporation, acting by and through its Department of Housing

lesingtheras)

HOUS. CORPORA corporation By: Name: Richard Koenig Taile: Executive Direct HOUSING OPPORTUNITY DEVELOPMENT CORPORATION, an Illinois not-for-profit

Title Executive Director

THE CHICAGO LIGHTHOUSE RESIDENCES 4, LLC, an Illino's limited liability company

The Chicago Ogethouse Residences 4 By: Manager, LLC, an Illinois limited liability company its Managing Member Tri CO

By:

Name: David B. Brint Title: Manager

2219242008 Page: 15 of 47

### **UNOFFICIAL COPY**

IN WITNESS WHEREOF, the City, the Sponsor and the Owner have executed, by their duly authorized representatives, this Regulatory Agreement as of the date first written hereinabove.

> CITY OF CHICAGO, an Illinois municipal corporation, acting by and through its Department of Housing

By:

Name: Marisa Novara Title: Commissioner

HOUSING OPPORTUNITY DEVELOPMENT CORPORATION, an Illinois not-for-profit corporation

property or Cook By: <u>Halles</u> Name: Richard Koenig

Title Executive Director

THE CHICAGO LIGHTHOUSE RESIDENCES 4, LLC, an Hunois limited liability company

The Chicago Lighthouse Residences 4 By: Manager, LLC, an Illinois limited liability company its Managing Member )FFiC

By:

Name: David B. Brint

Title: Manager

2219242008 Page: 16 of 47

### **UNOFFICIAL COPY**

IN WITNESS WHEREOF, the City, the Sponsor and the Owner have executed, by their duly authorized representatives, this Regulatory Agreement as of the date first written hereinabove.

> CITY OF CHICAGO, an Illinois municipal corporation, acting by and through its Department of Housing

n.		
н	v	•
ີ	Υ.	•

#### HOUSING OPPORTUNITY DEVELOPMENT CORPORATION, an Illinois not-for-profit

Title: Executive Director

# HOUS. CORPORA corporation By: Name: Richard Koenig Twic: Executive Direc THE CHICACO LIGHTHOUSE RESIDENCES 4, LLC, an Illinois limited liability company

The Chicago Cighthouse Residences 4 By: Manager, LLC, an Illinois limited liability company its Managing Member

By:

Name: David B. Brint Title: Manager

2219242008 Page: 17 of 47

. .

### **UNOFFICIAL COPY**

STATE OF ILLINOIS	)
	) SS
COUNTY OF COOK	)

I, the undersigned, a notary public in and for the County and State aforesaid, DO HEREBY CERTIFY THAT Marisa Novara, personally known to me to be the Commissioner of the Department of Housing of the City of Chicago, Illinois (the "City") and personally known to me to be the same person whose name is subscribed to the foregoing instrument, appeared before me this day in person and acknowledged that as such Commissioner, he signed and delivered said instrument pur uant to authority given by the City as his free and voluntary act and as the free and voluntary act and deed of said City, for the uses and purposes therein set forth.

GIVEN under my band and notarial seal this $1st$ day of $Jaby$ , 2022.
Manufactor Notary Public
(SEAL) OFFICIAL SEAL WILLIAM A NYBERG NOTARY PUBLIC - STATE OF ILLINOIS MY COMMISSION EXPIRES:09/25:24
Ciertis Orrei

2219242008 Page: 18 of 47

### **UNOFFICIAL COPY**

STATE OF ILLINOIS ) ) ss COUNTY OF COOK )

I, the undersigned, a Notary Public in and for the county and State aforesaid, do hereby certify that David B. Brint, personally known to me to be the Manager of The Chicago Lighthouse Residences 4 Manager, LLC, an Illinois limited liability company ("Managing Member"), the managing member of The Chicago Lighthouse Residences 4, LLC, an Illinois limited liability company, and personally known to me to be the same person whose name is subscribed to the foregoing instrument, sppeared before me this day in person and severally acknowledged that as such Manager, he signed and delivered the said instrument, pursuant to authority given by the members of Managing Member as his free and voluntary act, and as the free and voluntary act and deed of The Chicago Lighthouse Residences 4, LLC, for the uses and purposes therein set forth.

Given under my hand and official seal this <u>28</u> day of <u>June</u>, 2022. Julia Totarer Notary Public (SEAL) YULIA TOKAREV Junit Clark, SOFF. OFFICIAL SEAL Notary Public, State of Illinois My Commission Expires July 27, 2022

2219242008 Page: 19 of 47

### **UNOFFICIAL COPY**

STATE OF ILLINOIS	)
	) SS.
COUNTY OF COOK	)

I, the undersigned, a Notary Public in and for the county and State aforesaid, do hereby certify that Richard Koenig, personally known to me to be the Executive Director of Housing Opportunity Development Corporation, an Illinois not-for-profit corporation ("Sponsor"), and personally known to me to be the same person whose name is subscribed to the foregoing instrument, appeared before me this day in person and severally acknowledged that as such Executive Director of Sponsor, s/he signed and delivered the said instrument, pursuant to authority given by the board of directors of Sponsor as her/his free and voluntary act, and as the free and voluntary act and deed of Sponsor, for the uses and purposes therein set forth.


Given under the hand and official seal this  $\frac{1}{\sqrt{2}}$  day of  $\frac{\sqrt{2}}{\sqrt{2}}$ \_, 2022. OFFICIAL SE'L Notary Public Kalimaniphuso ROSEMARIE J RUSSO NOTARY PUBLIC - STATE C FILLINOIS MY COMMISSION EXPIRES: 10/ 1/2 County Clark's Office (SEAL)

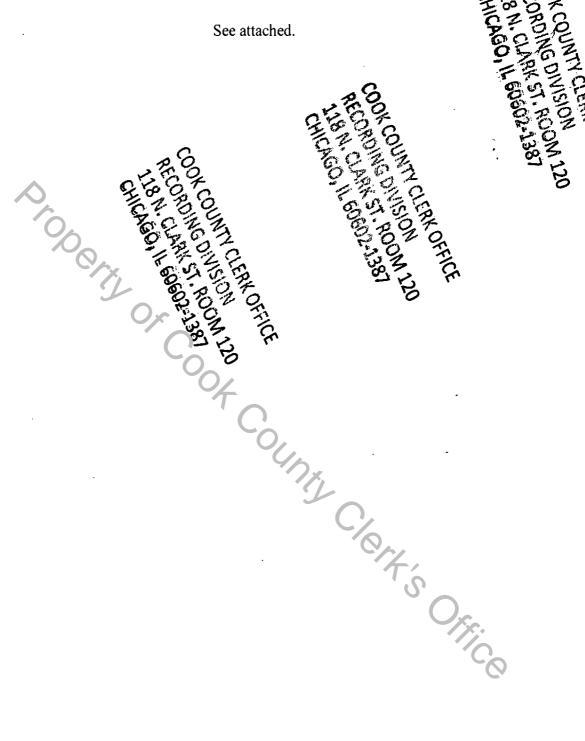
2219242008 Page: 20 of 47

# UNOFFICIAL COP

#### **SCHEDULE 1**

See attached.





2219242008 Page: 21 of 47

### **UNOFFICIAL COPY**

#### PARCEL 1:

FOR REFERENCE ONLY: 4% UNIT 401 through 901 4TH FLOOR-9TH FLOOR That part of Lots 135 through 145, both included, along with the 12 foot vacated alley lying North of said Lots 139 through 145, (excepting the South 42 feet of said Lots 139 through 161 taken for roadway) in Yeaton's and Taylor's Subdivision of Lots 5, 6 and 7 in Codwise's Subdivision of the West Half of the Southeast Quarter of Section 18 Township 39 North Range 14 East of the Third Principal Meridian, except 1 chain 37 links all along the West side thereof, more particularly described as follows;

Commencing at the Northeast corner of said Lot 138; thence North 89 degrees 36 minutes 19 seconds West along the North line of said Lot 138 a distance of 7.24 feet; thence South 00 degrees 25 minutes 45 seconds West 6.24 feet to the Point of Beginning; thence South 00 degrees 25 minutes 45 seconds West 26.64 feet; thence North 89 degrees 34 minutes 15 seconds West 20.78 feet; thence North 00 degrees 25 minutes 45 seconds East 26.64 feet; thence South 89 degrees 34 minutes 15 seconds East 20.78 feet; thence South 00 degrees 34 minutes 15 seconds East 20.78 feet; thence South 00 degrees 34 minutes 15 seconds East 20.78 feet to the Point of Beginning, lying above an elevation of 47.15 feet, an 4 below an elevation of 111.15 feet, City of Chicago Datum, in Cook County, Illinois.

FOR REFERENCE ONLY: 4% UNITS 402-406, 502-506, 602-606, 702-706, 802-806 4TH FLOOR-8TH FLOOR

That part of Lots 135 through 145, both included, along with the 12 foot vacated alley lying North of said Lots 139 through 145, (excepting the South 42 feet of said Lots 139 through 161 taken for roadway) in Yeaton's and Taylor's Subdivision of Lots 5, 6 and 7 in Codwise's Subdivision of the West Half of the Southeast Quarter of Section 18 Township 39 North Range 14 East of the Third Principal Meridian, except 1 chain 57 links all along the West side thereof, more particularly described as follows;

Commencing at the Northeast corner of said Lot 138; thence North 89 degrees 36 minutes 19 seconds West along the North line of said Lot 138 a distance of 39.25 feet; thence South 00 degrees 25 minutes 45 seconds West 6.24 feet to the Point of Beginning: thence South 00 degrees 25 minutes 45 seconds West 27.55 feet; thence North 89 degrees 34 minutes 15 seconds West 8.50 feet; thence North 00 degrees 25 minutes 45 seconds East 0.71 reet, thence North 89 degrees 34 minutes 15 seconds West 6.43 feet; thence South 00 degrees 25 minutes 45 seconds West 6.47 feet; thence North 89 degrees 34 minutes 15 seconds West 1.50 feet; thence South 00 degrees 25 minutes 45 seconds West 6.40 feet; thence South 89 degrees 34 minutes 15 seconds East 1.50 feet; thence South 00 degrees 25 minutes 45 seconds West 27.90 feet; thence North 89 degrees 34 minutes 15 seconds West 1.50 feet; thence South 00 degrees 25 minutes 45 seconds West 5.73 feet; thence South 89 degrees 34 minutes 15 seconds East 1.50 feet; thence South 00 degrees 25 minutes 45 seconds West 15.80 feet; thence North 89 degrees 34 minutes 15 seconds West 1.50 feet; thence South 00 degrees 25 minutes 45 seconds West 5.73 feet; thence South 89 degrees 34 minutes 15 seconds East 1.50 feet; thence South 00 degrees 25 minutes 45 seconds West 21.18 feet; thence North 89 degrees 34 minutes 15 seconds West 1.50 feet; thence South 00 degrees 25 minutes 45 seconds West 5.73 feet; thence South 89 degrees 34 minutes 15 seconds East 1.50 feet; Thence South 00 degrees 25 minutes 45 seconds West 7.84 feet; thence North 89 degrees 34 minutes 15 seconds West 25.79 feet; thence North 00 degrees 25 minutes 45 seconds East 129.61 feet; thence South 89 degrees 34 minutes 15 seconds East 40.72 feet to the Point of

Beginning, lying above an elevation of 47.15 feet, and below an elevation of 100.48, City of Chicago Datum, in Cook County, Illinois.

### FOR REFERENCE ONLY: 4% UNITS 512-513, 612-613, 712-713, 812-813, 912-913 5TH FLOOR-9TH FLOOR

That part of Lots 135 through 145, both included, along with the 12 foot vacated alley lying North of said Lots 139 through 145, (excepting the South 42 feet of said Lots 139 through 161 taken for roadway) in Yeaton's and Taylor's Subdivision of Lots 5, 6 and 7 in Codwise's Subdivision of the West Half of the Southeast Quarter of Section 18 Township 39 North Range 14 East of the Third Principal Meridian, except 1 chain 37 links all along the West side thereof, more particularly described as follows:

Commencing at the Southeast corner of said Lot 139, excepting the South 42 feet of said Lot, being the North Right of Way line of Roosevelt Road; thence North 89 degrees 36 minutes 19 seconds West along the North line of said Roosevelt Road a distance of 22.36 feet; thence North 00 degrees 25 minutes 45 seconds East 84.64 feet to the Point of Beginning; thence North 89 degrees 34 minutes 15 seconds West 25.74 feet; thence North 00 degrees 25 minutes 45 seconds East 5.74 feet; thence North 00 degrees 34 minutes 15 seconds East 5.77 feet; thence North 89 degrees 34 minutes 15 seconds East 5.77 feet; thence North 89 degrees 34 minutes 15 seconds East 5.77 feet; thence North 00 degrees 25 minutes 45 seconds East 5.77 feet; thence North 00 degrees 25 minutes 45 seconds East 5.78 feet; thence North 00 degrees 25 minutes 15 seconds East 1.50 feet; thence South 89 degrees 34 minutes 15 seconds East 1.50 feet; thence North 00 degrees 25 minutes 45 seconds East 5.78 feet; thence North 00 degrees 25 minutes 45 seconds East 5.79 feet; thence North 00 degrees 25 minutes 45 seconds East 5.79 feet; thence North 00 degrees 25 minutes 45 seconds East 5.79 feet; thence North 00 degrees 25 minutes 45 seconds East 5.79 feet; thence North 00 degrees 25 minutes 45 seconds East 5.79 feet; thence North 00 degrees 25 minutes 45 seconds East 5.79 feet; thence North 00 degrees 25 minutes 45 seconds East 5.79 feet; thence North 00 degrees 25 minutes 45 seconds East 5.79 feet; thence North 00 degrees 25 minutes 45 seconds East 5.79 feet; thence North 00 degrees 34 minutes 15 seconds East 5.79 feet; thence North 00 degrees 34 minutes 15 seconds East 5.79 feet; thence North 00 degrees 25 minutes 45 seconds East 5.79 feet; thence North 00 degrees 25 minutes 45 seconds East 5.79 feet; thence North 00 degrees 25 minutes 45 seconds East 5.79 feet; thence North 00 degrees 25 minutes 45 seconds East 5.79 feet; thence South 89 degrees 34 minutes 15 seconds East 25.74 feet; thence South 00 degrees 25 minutes 45 seconds East 25.74 feet; thence South

#### FOR REFERENCE ONLY: 4% UNITS 902-905 9TH FLOOR

That part of Lots 135 through 145, both included, along with the 12 foot vacated alley lying North of said Lots 139 through 145, (excepting the South 42 feet of said Lots 139 through 161 taken for roadway) in Yeaton's and Taylor's Subdivision of Lots 5, 6 and 7 in Codwise's Subdivision of the West Half of the Southeast Quarter of Section 18 Township 39 North Range 14 East of the Third Principal Meridian, except 1 chain 37 links all along the West side thereof, more particularly described as follows;

Commencing at the Northeast corner of said Lot 138; thence North 89 degrees 36 minutes 19 seconds West along the North line of said Lot 138 a distance of 39.25 feet; thence South 00 degrees 25 minutes 45 seconds West 6.24 feet to the Point of Beginning; thence South 00 degrees 25 minutes 45 seconds West 27.55 feet; thence North 89 degrees 34 minutes 15 seconds West 8.50 feet; thence North 00 degrees 25 minutes 45 seconds West 6.43 feet; thence South 00 degrees 25 minutes 45 seconds West 6.43 feet; thence South 00 degrees 25 minutes 45 seconds West 6.43 feet; thence South 00 degrees 25 minutes 45 seconds West 6.43 feet; thence South 00 degrees 25 minutes 45 seconds West 6.47 feet; thence North 89 degrees 34 minutes 15 seconds West 6.40 feet; thence South 89 degrees 34 minutes 15 seconds West 6.40 feet; thence South 89 degrees 34 minutes 15 seconds West 1.50 feet; thence South 00 degrees 25 minutes 45 seconds West 6.40 feet; thence South 89 degrees 34 minutes 15 seconds West 6.40 feet; thence South 89 degrees 34 minutes 15 seconds West 6.40 feet; thence South 89 degrees 34 minutes 15 seconds West 6.40 feet; thence South 89 degrees 34 minutes 15 seconds West 5.50 feet; thence South 00 degrees 25 minutes 45 seconds West 5.50 feet; thence South 00 degrees 25 minutes 45 seconds West 5.50 feet; thence South 89 degrees 34 minutes 15 seconds West 5.50 feet; thence South 89 degrees 34 minutes 15 seconds West 5.50 feet; thence South 89 degrees 34 minutes 15 seconds West 5.50 feet; thence South 00 degrees 25 minutes 45 seconds West 5.50 feet; thence South 89 degrees 34 minutes 15 seconds West 5.50 feet; thence South 00 degrees 34 minutes 15 seconds West 5.50 feet; thence South 00 degrees 25 minutes 45 seconds West 27.90 feet; thence North 89

2219242008 Page: 23 of 47

### **UNOFFICIAL COPY**

degrees 34 minutes 15 seconds West 1.50 feet; thence South 00 degrees 25 minutes 45 seconds West 5.73 feet; thence South 89 degrees 34 minutes 15 seconds East 1.50 feet; thence South 00 degrees 25 minutes 45 seconds West 15.80 feet; thence North 89 degrees 34 minutes 15 seconds West 1.50 feet; thence South 00 degrees 25 minutes 45 seconds West 5.73 feet; thence South 89 degrees 34 minutes 15 seconds East 1.50 feet; thence South 00 degrees 25 minutes 45 seconds West 10.52 feet; thence North 89 degrees 34 minutes 15 seconds West 10.52 feet; thence North 89 degrees 34 minutes 15 seconds West 10.52 feet; thence North 89 degrees 34 minutes 15 seconds West 25.79 feet; thence North 00 degrees 25 minutes 45 seconds East 105.39 feet; thence South 89 degrees 34 minutes 15 seconds East 40.72 feet to the Point of Beginning, lying above an elevation of 100.48 feet, and below an elevation of 111.15 feet, City of Chicago Datum, in Cook County, Illinois.

#### FOR REFERENCE ONLY: 4% COMMON AREA

That part of Lots 135 through 145, both included, along with the 12 foot vacated alley lying North of said Lots 122 through 145, (excepting the South 42 feet of said Lots 139 through 161 taken for roadway) in Vecton's and Taylor's Subdivision of Lots 5, 6 and 7 in Codwise's Subdivision of the West Falf of the Southeast Quarter of Section 18 Township 39 North Range 14 East of the Third Principal Meridian, except 1 chain 37 links all along the West side thereof, more particularly described as follows;

Beginning at the Northeast corner of said Lot 138; thence South 00 degrees 17 minutes 07 seconds West along the East line of said Lots 138 and 139 and said Vacated 12 foot Alley, 195.00 feet to the North line of Roosevelt Road; thence North 89 degrees 36 minutes 19 seconds West along said North line 154.00 feet; thence North 00 degrees 17 minutes 07 seconds East 82.00 feet; thence South 89 degrees 36 minutes 13 seconds East 64.00 feet; thence North 00 degrees 17 minutes 07 seconds East 113.00 feet to the North line of said Lot 135; thence South 89 degrees 36 minutes 19 seconds East along the North line of said Lots 135, 136, 137 and 138, a distance of 90.00 feet to the Point of Beginning;

EXCEPTING THEREFROM the following described parcel: Commencing at the Southeast corner of said Lot 139, excepting the South 42 feet of said Lot, being the North Right of Way line of Roosevelt Road; thence North 89 degrees 36 minutes 19 seconds Viest along the North line of said Roosevelt Road a distance of 7.73 feet; thence North 00 degrees 25 minutes 45 seconds East 4.36 feet to the Point of Beginning; thence North 89 degrees 34 minutes 15 seconds West 49.80 feet; thence North 00 degrees 25 minutes 45 seconds East 9.97 feet; thence North 89 degrees 34 minutes 15 seconds West 22.99 feet; thence North 00 degrees 25 minutes 45 seconds East 14.23 feet; thence South 89 degrees 34 minutes 15 seconds West 24.20 feet; to the Point of Beginning, lying above an elevation of 13.65 feet, and below an elevation of 26.65 feet, City of Chicago Datum;

ALSO EXCEPTING THEREFROM the following described parcel: Commencing at the Southeast corner of said Lot 139, excepting the South 42 feet of said Lot, being the North Right of Way line of Roosevelt Road; thence North 89 degrees 36 minutes 19 seconds West along the North line of said Roosevelt Road a distance of 22.36 feet; thence North 00 degrees 25 minutes 45 seconds East 4.37 feet to the Point of Beginning; thence North 89 degrees 34 minutes 15 seconds West 25.74 feet; thence North 00 degrees 25 minutes 45 seconds East 17.19 feet; thence South 89 degrees 34 minutes 15 seconds East 1.50 feet; thence North 00 degrees 25 minutes 45

2219242008 Page: 24 of 47

### **UNOFFICIAL COPY**

seconds East 6.40 feet; thence North 89 degrees 34 minutes 15 seconds West 1.50 feet; thence North 00 degrees 25 minutes 45 seconds East 19.91 feet; thence South 89 degrees 34 minutes 15 seconds East 1.50 feet; thence North 00 degrees 25 minutes 45 seconds East 5.73 feet; thence North 89 degrees 34 minutes 15 seconds West 1.50 feet; thence North 00 degrees 25 minutes 45 seconds East 21.82 feet; thence South 89 degrees 34 minutes 15 seconds East 1.50 feet; thence North 00 degrees 25 minutes 45 seconds East 6.23 feet; thence North 89 degrees 34 minutes 15 seconds West 1.50 feet; thence North 00 degrees 25 minutes 45 seconds East 2.67 feet; thence South 89 degrees 34 minutes 15 seconds East 25.74 feet; thence South 00 degrees 25 minutes 45 seconds West 79.83 feet, to the Point of Beginning, lying above an elevation of 47.15 feet, and below an elevation of 111.15 feet, City of Chicago Datum;

ALSO EXCEPTING THEREFROM the following described parcel: Commencing at the Southeast corner of said Lot 139, excepting the South 42 feet of said Lot, being the North Right of Way line of Roosevelt Road; thence North 89 degrees 36 minutes 19 seconds West along the North line of said Roosevelt Road a distance of 80.52 feet; thence North 00 degrees 25 minutes 45 seconds East 14.37 fee to the Point of Beginning; thence continuing North 00 degrees 25 minutes 45 seconds East 44.52 left; thence South 89 degrees 34 minutes 15 seconds East 25.79 feet; thence South 00 degrees 25 minutes 45 seconds West 7.67 feet; thence North 89 degrees 34 minutes 15 seconds West 1.50 feet, thence South 00 degrees 25 minutes 45 seconds West 5.73 feet; thence South 89 degrees 34 minutes 15 seconds East 1.50 feet; thence South 00 degrees 25 minutes 45 seconds East 21.82 feet; thence North 89 degrees 34 minutes 15 seconds West 1.50 feet; thence South 00 degrees 25 minutes 45 s/ cor ds West 6.23 feet; thence South 89 degrees 34 minutes 15 seconds East 1.50 feet; thence South 60 degrees 25 minutes 45 seconds West 2.72 feet; thence North 89 degrees 34 minutes 15 seconds West 2.80 feet; thence South 00 degrees 25 minutes 45 seconds West 0.36 feet; thence North 89 degrees 34 minutes 15 seconds West 22.99 feet to the Point of Beginning, lying above an elevation of 47.15 feet, and below an elevation of 100.48 feet, City of Chicago Datum;

ALSO EXCEPTING THEREFROM the following described parcel: Commencing at the Southeast corner of said Lot 139, excepting the South 42 feet of said Lot, being the North Right of Way line of Roosevelt Road; thence North 89 degrees 36 minutes 19 seconds West along the North line of said Roosevelt Road a distance of 80.52 feet; thence North 00 cegrees 25 minutes 45 seconds East 14.37 feet to the Point of Beginning; thence continuing North C0 argrees 25 minutes 45 seconds East 68.74 feet; thence South 89 degrees 34 minutes 15 second. East 25.79 feet; thence South 00 degrees 25 minutes 45 seconds West 10.35 feet; thence North 89 degrees 34 minutes 15 seconds West 1.50 feet; thence South 00 degrees 25 minutes 45 seconds West 5.73 feet; thence South 89 degrees 34 minutes 15 seconds East 1.50 feet; thence South 00 degrees 25 minutes 45 seconds East 15.80 feet; thence North 89 degrees 34 minutes 15 seconds West 1.50 feet; thence South 00 degrees 25 minutes 45 seconds West 5.73 feet; thence South 89 degrees 34 minutes 15 seconds East 1.50 feet; thence South 00 degrees 25 minutes 45 seconds West 21.82 feet; thence North 89 degrees 34 minutes 15 seconds West 1.50 feet; thence South 00 degrees 25 minutes 45 seconds West 6.23 feet; thence South 89 degrees 34 minutes 15 seconds East 1.50 feet; thence South 00 degrees 25 minutes 45 seconds West 2.72 feet; thence North 89 degrees 34 minutes 15 seconds West 2.80 feet; thence South 00 degrees 25 minutes 45 seconds West 0.36 feet; thence North 89 degrees 34 minutes 15 seconds West 22.99 feet to the Point of

Beginning, lying above an elevation of 100.48 feet, and below an elevation of 111.15 feet, City of Chicago Datum;

ALSO EXCEPTING THEREFROM the following described parcel: Commencing at the Northeast corner of said Lot 138; thence North 89 degrees 36 minutes 19 seconds West along the North line of said Lot 138 a distance of 7.24 feet; thence South 00 degrees 25 minutes 45 seconds West 6.24 feet to the Point of Beginning; thence South 00 degrees 25 minutes 45 seconds West 26.64 feet; thence North 89 degrees 34 minutes 15 seconds West 20.78 feet; thence North 00 degrees 25 minutes 45 minutes 15 seconds East 20.78 feet to the Point of Beginning, lying above an elevation of 47.15 feet, and below an elevation of 111.15 feet, City of Chicago Datum;

ALSO EXCEPTING THEREFROM the following described parcel: Commencing at the Northeast corner of aid Lot 138; thence North 89 degrees 36 minutes 19 seconds West along the North line of said Lot 38 a distance of 39.25 feet; thence South 00 degrees 25 minutes 45 seconds West 6.24 feet to the Point of Beginning; thence South 00 degrees 25 minutes 45 seconds West 27.55 feet; thence North 89 degrees 34 minutes 15 seconds West 8.50 feet; thence North 00 degrees 25 minutes 45 seconds East 0.71 feet; thence North 89 degrees 34 minutes 15 seconds West 6.43 feet; thence So ith 00 degrees 25 minutes 45 seconds West 6.47 feet; thence North 89 degrees 34 minutes 15 seconds West 1.50 feet; thence South 00 degrees 25 minutes 45 seconds West 6.40 feet; thence South 89 degrees 34 minutes 15 seconds East 1.50 feet; thence South 00 degrees 25 minutes 45 seconds West 27.90 feet; thence North 89 degrees 34 minutes 15 seconds West 1.50 feet; thence South 00 degrees 25 minutes 45 seconds West 5.73 feet; thence South 89 degrees 34 minutes 15 seconds East 1.50 reet; thence South 00 degrees 25 minutes 45 seconds West 15.80 feet; thence North 89 degrees 34 minutes 15 seconds West 1.50 feet; thence South 00 degrees 25 minutes 45 seconds West 5.73 feet; theree South 89 degrees 34 minutes 15 seconds East 1.50 feet; thence South 00 degrees 25 minutes 45 seconds West 21.18 feet; thence North 89 degrees 34 minutes 15 seconds West 1.50 feet; thence South 00 degrees 25 minutes 45 seconds West 5.73 feet; thence South 89 degrees 34 minutes 15 seconds East 1.50 feet; Thence South 00 degrees 25 minutes 45 seconds West 7.84 feet; thence North 59 degrees 34 minutes 15 seconds West 25.79 feet; thence North 00 degrees 25 minutes 45 seconds East 129.61 feet; thence South 89 degrees 34 minutes 15 seconds East 40.72 feet to the Point of Beginning, lying above an elevation of 47.15 feet, and below an elevation of 100.48, City of Chicago Datum;

ALSO EXCEPTING THEREFROM the following described parcel: Commencing at the Southeast corner of said Lot 139, excepting the South 42 feet of said Lot, being the North Right of Way line of Roosevelt Road; thence North 89 degrees 36 minutes 19 seconds West along the North line of said Roosevelt Road a distance of 22.36 feet; thence North 00 degrees 25 minutes 45 seconds East 84.64 feet to the Point of Beginning; thence North 89 degrees 34 minutes 15 seconds West 25.74 feet; thence North 00 degrees 25 minutes 45 seconds East 7.67 feet; thence South 89 degrees 34 minutes 15 seconds East 1.50 feet; thence North 00 degrees 25 minutes 45 seconds East 5.73 feet; thence North 89 degrees 34 minutes 15 seconds West 1.50 feet; thence North 00 degrees 25 minutes 45 seconds East 21.18 feet; thence South 89 degrees 34 minutes 15 seconds East 1.50 feet; thence North 00 degrees 25 minutes 45 seconds East 5.73 feet; thence North 89 degrees 34 minutes 15 seconds East 21.18 feet; thence South 89 degrees 34 minutes 15 seconds East 1.50 feet; thence North 00 degrees 25 minutes 45 seconds East 1.50 feet; thence South 89 degrees 34 minutes 15 seconds East 1.50 feet; thence South 89 degrees 34 minutes 15 seconds East 1.50 feet; thence North 00 degrees 25 minutes 45 seconds East 5.73 feet; thence South 89 degrees 34 minutes 15 seconds East 5.73 feet; thence North 00 degrees 25 minutes 45 seconds East 5.73 feet; thence North 89 degrees 34 minutes 15 seconds West 1.50 feet; thence North 00 degrees 25 minutes 45

2219242008 Page: 26 of 47

# **UNOFFICIAL COPY**

South 00 degrees 25 minutes 45 seconds West 48.03 feet, to the Point of Beginning, lying above an elevation of 57.82 feet, and below an elevation of 111.15 feet, City of Chicago Datum;

ALSO EXCEPTING THEREFROM the following described parcel: Commencing at the Northeast corner of said Lot 138; thence North 89 degrees 36 minutes 19 seconds West along the North line of said Lot 138 a distance of 39.25 feet; thence South 00 degrees 25 minutes 45 seconds West 6.24 feet to the Point of Beginning; thence South 00 degrees 25 minutes 45 seconds West 27.55 feet; thence North 89 degrees 34 minutes 15 seconds West 8.50 feet; thence North 00 degrees 25 minutes 45 seconds East 0.71 feet; thence North 89 degrees 34 minutes 15 seconds West 6.43 feet; thence South 00 degrees 25 minutes 45 seconds West 6.47 feet; thence North 89 degrees 34 minutes 15 seconds West 1.50 feet; thence South 00 degrees 25 minutes 45 seconds West 6.40 feet; thence South 89 degrees 34 minutes 15 seconds East 1.50 feet; thence South 00 degrees 25 minutes 45 seconds West 27.90 feet; thence North 89 degrees 34 minutes 15 seconds West 1.50 feet; thence South 00 degrees 25 minutes 45 seconds West 5.73 feet; thence South 89 degrees 34 minutes 15 seconds East 1.50 feet; thence South 00 degrees 25 minutes 45 seconds West 15.80 feet; thence North 89 degrees 34 minutes 15 seconds West 1.50 feet; thence South 00 degrees 25 minutes 45 seconds West 5.73 feet; thence South 89 degrees 34 minutes 15 seconds East 1.50 feet; thence South 20 degrees 25 minutes 45 seconds West 10.52 feet; thence North 89 degrees 34 minutes 15 seconds West 25.79 feet; thence North 00 degrees 25 minutes 45 seconds East 105.39 feet; thence South 29 degrees 34 minutes 15 seconds East 40.72 feet to the Point of Beginning, lying above an elevation of 100.48 feet, and below an elevation of 111.15 feet, City of Chicago Datum; OUNTY

All in Cook County, Illinois.

#### PARCEL 2:

Non-exclusive easement for ingress and egress for the benefit of Percel 1 as set forth and defined in the Declaration of Easement recorded as Document No. 87655930. ۲, S

#### PARCEL 3:

Non-exclusive easement for ingress and egress for the benefit of Parcel 1 as set forth and defined in the Declaration of Covenants, Conditions, Restrictions and Easements recorded concurrently herewith.

#### PARCEL 4:

Non-exclusive easement for ingress and egress for the benefit of Parcel 1 as set forth and defined in the Reciprocal Easement Agreement recorded concurrently herewith.

Commonly known as: 1801 West Grenshaw St., Chicago, IL 60608

Permanent Index Number: 17-18-423-045-0000

2219242008 Page: 27 of 47

### **UNOFFICIAL COPY**

#### SCHEDULE 2

#### I. ADDITIONAL DEFINITIONS

"Closing Date" shall mean the date on which this Agreement is made effective.

"MBE" and "MBE/WBE Program" shall have the respective meanings given to such terms in <u>Section 3</u> hereof.

"Morgage" shall mean that certain Junior Mortgage, Security Agreement and Financing Statement dated as of the date hereof from the Owner to the City securing that certain Note dated as of the date hereof from the Owner in favor of the City in the principal amount of \$7,899,003 evidencing a loar. from the City to the Owner to finance a portion of the costs of the Project.

"Permitted Encumbrances" shall mean (i) the Mortgage, (ii) those liens and encumbrances shown on <u>Exhibit C</u> to the Mortgage, (iii) leases of portions of the Property or the Project entered into after the date hereof in the Owner's ordinary course of business, and (iv) that certain Amended and Restated Mortgage, Security Agreement, Assignment of Leases and Rents, and Fixture Filing to be executed by Owner for the benefit of JPMorgan Chase Bank, N.A., a national banking association, that will encumber the Property upon Conversion (as such term is used in that certain Housing Loan Agreement dated of even date herewith between the Owner and the City).

"Project" shall mean 45 affordable dwelling with as well as related common space in a development involving the acquisition of land and construction of a building located at 1134 South Wood Street in Chicago, Illinois, which shall contain, as of the completion of construction thereof, a total of approximately 76 residential dwelling units contained therein of which all units shall be for low-income families. For the avoidance of doubt, the Project for purposes of this Regulatory Agreement shall refer exclusively to the 45 affordable units in the foregoing description.

"Project Budget" shall mean the detailed budget, including the General Contractor's sworn statement, of all Project costs, along with the name of the funding source oled to pay each such cost, which Project Budget shall be provided to and approved by the City not later than the Closing Date, together with any changes thereto as may be approved in writing by the City.

"Subcontractor" shall mean any person or entity having a contract with the General Contractor or any Subcontractor for the construction, equipping or supplying of labor or materials by such Subcontractor of any portion of the Project.

"WBE" shall have the meaning given to such term in Section 3 hereof.

### II. ADDITIONAL REPRESENTATIONS AND COVENANTS OF SPONSOR AND OWNER.

1. All 45 units in the Project shall be Eligible Units. The Sponsor received a reservation of Tax Credits from DOH in the amount of \$2,557,500 dated June 28, 2022. The Sponsor has received a certificate from DOH evidencing the total allocation of \$2,557,500 of Tax Credits, based on the value of the land upon which the Project (and the adjoining affordable housing project) is to be constructed (which includes the Tax Credits described in Section 2(e) and (f) below).

2. (a) The overall Project shall consist of the following unit configuration:

Number of Bedrooms	Number of Units	Income Restriction	Initial Rent
Studio	6	60% AMI	\$979
One	14	50% AMI (CHA-PBV)	\$1,548
One	13	60% AMI	\$1,049
Two	5	50% AMI (CHA-PBV)	\$1,799
Two	7	60% AMI	\$1,258
Total	45		

(b) The Eligible Units (60% A240) in the Project consist of the following:

Number of Bedrooms	Number of Units	Income Restriction	Initial Rent
Studio	6	60% AMI	\$979
One	13	60% A.M!	\$1,049
Two	7	60% AM	\$1,258
Total	26		

(c) The Eligible Units in the Project to be occupied by Very Low-Income Households (50% AMI) consist of the following:

Number of Bedrooms	Number of Units	Income Restriction	Jaual Rent
One	14	50% AMI (CHA-PBV)	\$T.548
Two	5	50% AMI (CHA-PBV)	\$1,799
Total	19		

(d) The type(s) of Households to be served by the Project are as follows: Very Low-Income Households and Low-Income Households.

(e) The amount of Tax Credits allocated by the City to the Sponsor, in connection with the Project, for General Operating Support is \$0.

(f) The amount of Tax Credits allocated by the City to the Sponsor, in connection with the Project, for Technical Assistance is \$0.

(g) The aggregate amount of Tax Credits described in (e) and (f) above does not exceed 10 percent of the total amount of Tax Credit allocated for the Project as described in Section 1 above.

(h) The Sponsor has received, on or before the Closing Date, one or more Donations in the aggregate amount totaling not less than \$5,000,000 and has provided to DOH the documentation required under the Regulations to evidence such Donation(s).

#### 3. MBE/WBE Commitment.

The Owner agrees for itself and shall contractually obligate the General Contractor to agree that during the Project:

(a) Consistent wab the findings which support, as applicable, (i) the Minority-Owned and Women-Owned Business Enterprise Procurement Program, Section 2-92-420 et seq., Municipal Code of Chicago (the "Procurement Program"), and (ii) the Minority- and Women-Owned Business Enterprise Construction Program, Section 2-92-650 et seq., Municipal Code of Chicago (the "Construction Progra n," and collectively with the Procurement Program, the "MBE/WBE Program"), and in reliance upon the provisions of the MBE/WBE Program to the extent contained in, and as qualified by, the provisions of this Section, during the course of the Project, at least the following percentages of the aggregate hard construction costs (as set forth in the Project Budget) shall be expended for contract participation by minority-owned businesses ("MBEs") and by women-owned businesses ("WBEs"):

(1) At least 26 percent by MBFs.

(2) At least six percent by WBEs.

(b) For purposes of this Section only:

(i) The Owner (and any party to whom a contract is let by the Owner in connection with the Project) shall be deemed a "contractor" (and any contract let by the Owner in connection with the Project) shall be deemed a "contract" or a "construction contract" as such territy are defined in Sections 2-92-420 and 2-92-670, Municipal Code of Chicago, as applicable.

C'lory

(ii) The term "minority-owned business" or "MBE" shall mean a business identified in the Directory of Certified Minority Business Enterprises published by the City's Department of Procurement Services, or otherwise certified by the City's Department of Procurement Services as a minority-owned business enterprise, related to the Procurement Program or the Construction Program, as applicable.

(iii) The term "women-owned business" or "WBE" shall mean a business identified in the Directory of Certified Women Business Enterprises published by the City's Department of Procurement Services, or otherwise certified by the City's Department of Procurement Services

as a women-owned business enterprise, related to the Procurement Program or the Construction Program, as applicable.

(c) Consistent with Sections 2-92-440 and 2-92-720, Municipal Code of Chicago, the Owner's MBE/WBE commitment may be achieved in part by the Owner's status as an MBE or WBE (but only to the extent of any actual work performed on the Project by the Owner) or by a joint venture with one or more MBEs or WBEs (but only to the extent of the lesser of (i) the MBE or WBE participation in such joint venture or (ii) the amount of any actual work performed on the Project by the MBE or WBE), by the Owner utilizing a MBE or a WBE as the General Contractor (but only to the extent of any actual work performed on the Project by the General Contractor). by subcontracting or causing the General Contractor to subcontract a portion of the Project from one or more MBEs or WBEs, or by the purchase of materials or services used in the Project from one or more MBEs or WBEs, or by any combination of the foregoing. Those entities which conscioute both a MBE and a WBE shall not be credited more than once with regard to the Owner's MBE/WBE commitment as described in this Section. In accordance with Section 2-92-730, Municipal Code of Chicago, the Owner shall not substitute any MBE or WBE General Contractor or Subcontractor without the prior written approval of DOH.

(d) The Owner shall deliver quarterly reports to DOH during the Project describing its efforts to achieve compliance with this MBE/WBE commitment. Such reports shall include, <u>inter alia</u>, the name and business address of each MBE and WBE solicited by the Owner or the General Contractor to work on the Project, and the responses received from such solicitation, the name and business address of each MBE or WBE actually involved in the Project, a description of the work performed or products or services supplied, the date and amount of such work, product or service, and such other information as may suist DOH in determining the Owner's compliance with this MBE/WBE commitment. The Owner shall maintain records of all relevant data with respect to the utilization of MBEs and WBEs in connection with the Project for at least five years after completion of the Project, and DOH shall have access to all such records maintained by the Owner, on five Business Days' notice, to allow the City to review the Owner's compliance with its commitment to MBE/WBE participation and the status of any MBE or WBE performing any portion of the Project.

(e) Upon the disqualification of any MBE or WBE General Contractor or subcontractor, if such status was misrepresented by the disqualified party, the Owner shall be obligated to discharge or cause to be discharged the disqualified General Contractor or Subcontractor and, if possible, identify and engage a qualified MBE or WBE as a replacement. For purposes of this subsection (e), the disqualification procedures are further described in Sections 2-92-540 and 2-92-730, Municipal Code of Chicago, as applicable.

(f) Any reduction or waiver of the Owner's MBE/WBE commitment as described in this Section shall be undertaken in accordance with Sections 2-92-450 and 2-92-730, Municipal Code of Chicago, as applicable.

(g) Prior to the commencement of the Project, the Owner shall be required to meet with the monitoring staff of DOH with regard to the Owner's compliance with its obligations under

this Section. The General Contractor and all major Subcontractors shall be required to attend this pre-construction meeting. During said meeting, the Owner shall demonstrate to DOH its plan to achieve its obligations under this Section, the sufficiency of which shall be approved by DOH. During the Project, the Owner shall submit the documentation required by this Section to the monitoring staff of DOH. Failure to submit such documentation on a timely basis, or a determination by DOH, upon analysis of the documentation, that the Owner is not complying with its obligations under this Section, shall, upon the delivery of written notice to the Owner, be deemed an Event of Default. Upon the occurrence of any such Event of Default, in addition to any other remedies provided under any of the Loan Documents, the City may: (1) issue a written demand to the Owner to halt the Project, (2) withhold any further payment of any Loan proceeds to the Owner or the General Contractor, or (3) seek any other remedies against the Owner available at lay or in equity.

#### 4. <u>City Pesident Employment Requirement</u>.

The Owner agrees for itself and its successors and assigns, and shall contractually obligate the General Contractor and shall cause the General Contractor to contractually obligate the Subcontractors, as applicable, to agree, that during the Project they shall comply with the minimum percentage of total worker hours performed by actual residents of the City as specified in Section 2-92-330 of the Municipal Code of Chicago (at least 50 percent of the total worker hours worked by persons on the site of the Project shall be performed by actual residents of the City); provided, however, that in addition to complying with this percentage, the Owner, the General Contractor and the Subcontractors shall be required to make good faith efforts to utilize qualified residents of the City in both unskilled and skilled labor positions.

The Owner may request a reduction or waiver or 'n's minimum percentage level of Chicagoans as provided for in Section 2-92-330 of the Municipal Code of Chicago in accordance with standards and procedures developed by the Chief Procurement Officer of the City (the "Chief Procurement Officer").

"Actual residents of the City" shall mean persons domiciled within the City. The domicile is an individual's one and only true, fixed and permanent home and principal establishment.

The Owner, the General Contractor and the Subcontractors shall provide for the maintenance of adequate employee residency records to ensure that actual Chicago residents are employed on the Project. The Owner, the General Contractor and the Subcontractors shall maintain copies of personal documents supportive of every Chicago employee's actual record of residence.

Weekly certified payroll reports (U.S. Department of Labor Form WH-347 or equivalent) shall be submitted to the Commissioner of DOH in triplicate, which shall identify clearly the actual residence of every employee on each submitted certified payroll. The first time that an employee's name appears on a payroll, the date that the company hired the employee should be written in after the employee's name.

The Owner, the General Contractor and the Subcontractors shall provide full access to their employment records to the Chief Procurement Officer, the Commissioner of DOH, the Superintendent of the Chicago Police Department, the Inspector General or any duly authorized representative thereof. The Owner, the General Contractor and the Subcontractors shall maintain all relevant personnel data and records for a period of at least three years after final acceptance of the work constituting the Project.

At the direction of DOH, affidavits and other supporting documentation will be required of the Owner, the General Contractor and the Subcontractors to verify or clarify an employee's actual addre's when doubt or lack of clarity has arisen.

Good fa th efforts on the part of the Owner, the General Contractor and the Subcontractors to provide utilization of actual Chicago residents (but not sufficient for the granting of a waiver request as provided for in the standards and procedures developed by the Chief Procurement Officer) shall not suffice to replace the actual, verified achievement of the requirements of this Section concerning the worker hours performed by actual Chicago residents.

When work at the Project is completed, in the event that the City has determined that the Owner failed to ensure the fulfillment of the requirement of this Section concerning the worker hours performed by actual Chicago residents or failed to report in the manner as indicated above, the City will thereby be damaged in the failure to provide the benefit of demonstrable employment to Chicagoans to the degree stipulated in this Section. Therefore, in such a case of non-compliance, it is agreed that 1/20 of 1 percent, 0.0005, of the aggregate hard construction costs set forth in the Project Budget (as the same shall be evidenced by approved contract value for the actual contracts) shall be surrendered by the Owner to the City in payment for each percentage of shortfall toward the stipulated residency requirement. Failure to report the residency of employees entirely and correctly shall result in the surrander of the entire liquidated damages as if no Chicago residents were employed in either of the cate; ories. The willful falsification of statements and the certification of payroll data may subject the Owner, the General Contractor and/or the Subcontractors to prosecution. Any retainage to cover contract performance that may become due to the Owner pursuant to Section 2-92-250 of the Municipal Code of Chicago may be withheld by the City pending the Chief Procurement Office's determination whether the Owner must surrender damages as provided in this paragraph.

Nothing herein provided shall be construed to be a limitation upon the "Notice of Requirements for Affirmative Action to Ensure Equal Employment Opportunity, Executive Order 11246" and "Standard Federal Equal Employment Opportunity, Executive Order 11246," or other affirmative action required for equal opportunity under the provisions of this Regulatory Agreement.

The Owner shall cause or require the provisions of this Section to be included in the Construction Contract and all applicable Subcontracts.

#### 5. Rent Restrictions.

At no time shall the rents for the Eligible Units in the Project exceed, on a monthly basis, maximum gross rent figures as provided under the definition of "Affordable Housing Project" at 20 ILCS 3805/7.28, as amended from time to time. The Owner shall not increase the rent for any of the Eligible Units in the Project without the prior written approval of DOH. DOH shall annually provide the Owner a chart containing the maximum rents for the Eligible Units in the Project. If the Owner wishes to increase the rents for any of the Eligible Units in the Project (including an increase to any amount which is below the maximum rents provided), the Owner must first submit a rent increase approval request to DOH in a form satisfactory to DOH. No increase in the rent for any of the Eligible Units in the Project shall be permitted without the prior written consent of DOH.

6. (a) For purposes of Section 12, the Owner's address shall be:

Chicago Lighthouse Residences 4, LLC c/o Brinshore Development, LLC 1603 Orrington Suite 450 Evanston, Illinois 60204 Attention: David Brint

With a copy to:

and V. The Chicago Lighthouse for the Blind and Visually Impaired 1850 W. Roosevelt Road Chicago, Illinois 60608 Attention: Janet Szlyk

And to:

Applegate & Thorne-Thomsen, P.C. 425 S. Financial Place, Suite 1900 Chicago. Illinois 60605 Attention: Bennett P. Applegate, Sr.

And to:

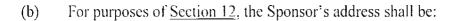
NEF Assignment Corporation, as nominee 10 South Riverside Plaza Suite 1700 Chicago. Illinois 60606

And to:

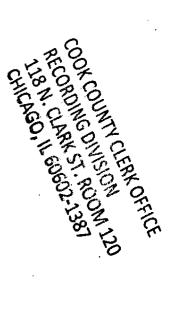
2219242008 Page: 34 of 47

# **UNOFFICIAL COPY**

Holland & Knight LLP 10 St. James Ave., 12<sup>th</sup> Floor Boston, MA 02116 Attention: Sean B. Leonard



Housing Opportunities Development Corporation 34. skokie, Attention: OR OCOCHANNE CLORENCE OFFICE 5340 Lincoln Avenue Skokie, Illinois 60077



#### Schedule 3, Page 1 SCHEDULE 3

#### CITY OF CHICAGO DEPARTMENT OF HOUSING

#### ANNUAL OWNER'S AND SPONSOR'S CERTIFICATION FOR PROJECT RECEIVING AFFORDABLE HOUSING TAX CREDITS

Owner:	
Sponsor:	
Project Name:	
Project Number:	

Owner Federal Employer Identification Number:

The Sponsor received from the Cio an allocation of affordable housing tax credits in connection with the Project pursuant to Section 7.28 of the Illinois Housing Development Act, 20 ILCS 3805/1 et seq., as amended (the "Act"), and the regulations promulgated thereunder by the Illinois Housing Development Authority at 47 Illinois Administrative Code Part 355, as amended (the "Regulations"). Pursuant to the Regulatory Agreement dated as of \_\_\_\_\_\_\_\_ mong the City, the Sponsor and the Owner (the "Regulatory Agreement"), the Owner is required to maintaid certain records concerning the Project and the City of Chicago (the "City") is authorized to monitor the Project's compliance with the requirements of the Regulatory Agreement. This Annual Owner's and Sponsor's Certification must be completed in its entirety and must be executed by the Owner and the Sponsor, notarized and returned to the City by October 1 of each year for the period commencing on the earlier of (a) October 1 of the Project, and ending on the first October 1 following completion of the construction of the Project, and ending on the first October 1 following the end of the City. Except as otherwise specifically indicated, capitalized terms contained herein shall have the meanings ascribed to them in the Regulatory Agreement.

#### A. INFORMATION

1. Please list the building identification numbers and address for each building included in the Project: (If there are additional buildings in the Project, please provide the requested information on a separate sheet and attach to this document.)

Building Identification Number Building Address

#### Schedule 3. Page 2

Has any change occurred, either directly or indirectly, (a) in the identity of the Owner, (b) in the 2. identity of any shareholder, partner, member, trustee or other owner of the Owner or (c) which would otherwise cause a change in the identity of the individuals who possess the power to direct the management and policies of the Owner since the date of the Regulatory Agreement or the most recent Annual Owner's and Sponsor's Certification?

Yes No

If Yes, provide all the appropriate documents.

No

Have the Owner's organizational documents been amended or otherwise modified since they were 3. submitted to the City?

Yes

If Yes, provide all amendments and modifications of the Owner's organizational documents.

Has the Sponsor been a recipient of any Donations during this year in connection with the Project? 4. No \_O

Yes

If Yes, provide the details.

#### **B. REPRESENTATIONS, WARRANTIES AND COVENANTS**

The Owner hereby represents and warrants to the City that each of the following statements is true Α. Clerk; and accurate and covenants as follows:

- 1. The Owner is [check as applicable]:
  - \_\_\_\_ an individual. (a)
  - \_\_\_\_ a group of individuals. (b)
  - \_\_\_\_a corporation incorporated and in good standing in the State of \_\_\_\_\_ (c)
  - \_\_\_\_a general partnership organized under the laws of the Stale of \_\_\_\_\_ (d)
  - \_\_\_\_ a limited partnership organized under the laws of the State of (e)
  - \_\_\_\_ a limited liability company organized under the laws of the State of (f)
  - \_\_\_\_\_other [please describe]: (g)
- The Owner is [check as applicable] (a) the owner of fee simple title to, (b) \_\_\_\_\_ the owner of 2. 100 percent of the beneficial interest in, or (c) the owner of a combined leasehold and fee simple interest which in the aggregate is a 100% interest in, the hereinafter described Project.
- The Project consists of \_\_\_\_\_ building(s) containing a total of \_\_\_\_\_ residential unit(s). 3.
- \_\_\_\_\_ of the residential unit(s) (the "Eligible Units") in the Project is/are occupied by 4. Low-Income Households (i.e., individuals whose income is 60 percent or less of area median

Schedule 3, Page 3

income) and \_\_\_\_\_ of the Eligible Units in the Project is/are occupied by Very Low-Income Households (i.e., individuals whose income is 50 percent or less of area median income).

- (b) For the 12-month period preceding the date hereof (the "Year"):
  - 1. 25 percent or more of the residential units in the Project were both rent-restricted (as described in the Regulatory Agreement) and occupied by Low-Income Households;
  - the Owner has received an annual income certification from each Low-Income Household and Very Low-Income Household and documentation to support such certification;
  - 3. all of the units in the Project were for use by the general public and used on a non-ransient basis;
  - 4. each building in the Project was suitable for occupancy, taking into account the health, safety and building codes of the City; and
  - 5. if an Eligible Unit became vacant during the Year, reasonable attempts were or are being made to rent such Eligible Unit or the next available residential unit in the Project of a comparable of smaller size to one or more Low-Income Households before any residential units in the Project were or will be rented to tenants who are not Low-Income Households.

(c) The Project constitutes an "Affordable Housing Project" as defined in Section 355.103 of the Regulations.

(d) None of the incomes of the Low-Income Households exceeds the applicable limits under the Regulations.

5. The Project is in compliance with all of the currently applicable requirements of the Regulatory Agreement, Section 7.28 of the Act, and the Regulations. The Owner will take whatever action is required to ensure that the Project complies with all requirements imposed by the Regulatory Agreement, Section 7.28 of the Act, and the Regulations during the periods required thereby.

The Owner shall retain, for the period required under the Regulatory Agreement, as from time to time amended and supplemented, all tenant selection documents, which include but are not limited to: income verification, employment verification, credit reports, leases and low-income computation forms, to be available for periodic inspections by the City or its representative. The Owner shall additionally retain records evidencing the Sponsor's Material Participation (as defined in the Regulations and required in the Regulatory Agreement) in the Project. The City, at its option, can periodically inspect the Project, and all tenancy-related and other documents to determine continued compliance of the Project with all-applicable requirements.

6. No litigation or proceedings have been threatened or are pending which may affect the interest of the Owner in the Project or the ability of the Owner to perform its obligations with respect thereto.

Schedule 3, Page 4

- 7. All units in each building included in the Project are affirmatively marketed and available for occupancy by all persons regardless of race, national origin, religion, creed, sex, age or handicap.
- 8. The Owner has not demolished any part of the Project or substantially subtracted from any real or personal property of the Project or permitted the use of any residential rental unit for any purpose other than rental housing. The Owner has used its best efforts to repair and restore the Project to substantially the same condition as existed prior to the occurrence of any event causing damage or destruction, or to relieve the condemnation, and thereafter to operate the Project in accordance with the terms of the Regulatory Agreement.
- 9. The Owner is in possession of all records which it is required to maintain pursuant to the terms of the Regulatory Agreement, Section 7.28 of the Act, and the Regulations, as well as any additional records which the City has determined to be necessary to the compliance and administration of the Project.
- 10. The Owner has not executed any agreement with provisions contradictory to, or in opposition to, the provisions of the Regulatory Agreement. The Owner shall continue to cooperate with the City and furnish such documents, reports, exhibits or showings as are required by the Regulatory Agreement, Section 7.28 of the Act, the Regulators and the City or the City's counsel.

If the Owner is unable to make any representation or warranty set forth above, the Owner must immediately contact the City and inform the City of the reason that the Owner is unable to make such representation or warranty.

Under penalties of perjury, the Owner declares that, to the best of its knowledge and belief, each response, representation, warranty and document delivered by the Owner in connection herewith is true, correct and complete and will continue to be true, correct and complete.

B. The Sponsor hereby represents and warrants to the City that each of the following statements is true and accurate and covenants as follows:

- 1. The Sponsor is a not-for-profit corporation incorporated and in good standing in the State of Illinois.
- 2. The Sponsor received an allocation of affordable housing tax credits from the City in the amount of \$\_\_\_\_\_\_ on \_\_\_\_\_\_, pursuant to Section 7.28 of the Act and the Regulations.
- 3. The Sponsor received, on or before the Closing Date, one or more Donations in the aggregate amount of \$\_\_\_\_\_\_ and provided to DOH the documentation required under the Regulations to evidence such Donation(s).
- 4. No litigation or proceedings have been threatened or are pending which may affect the ability of the Sponsor to perform its obligations with respect to the Project.
- 5. The Sponsor is in possession of all records which it is required to maintain pursuant to the terms of the Regulatory Agreement, Section 7.28 of the Act, and the Regulations, as well as any additional

#### Schedule 3, Page 5

records which the City has determined to be necessary for the Sponsor to hold in connection with the Project, including but not limited to evidence of the Material Participation of the Sponsor in the Project as required by the Regulations and the Regulatory Agreement.

6. The Sponsor has not executed any agreement with provisions contradictory to, or in opposition to, the provisions of the Regulatory Agreement. The Sponsor shall continue to cooperate with the City and furnish such documents, reports, exhibits or showings as are required by the Regulatory Agreement, Section 7.28 of the Act, the Regulations and the City or the City's counsel.

If the Sponsor is unable to make any representation or warranty set forth above, the Sponsor must immediately contact the City and inform the City of the reason that the Sponsor is unable to make such representation of warranty.

Under penalties of perjury, the Sponsor declares that, to the best of its knowledge and belief, each response, representation, warranty and document delivered by the Sponsor in connection herewith is true, correct and complete and will continue to be true, correct and complete.

### C. INDEMNIFICATION

The Owner and the Sponsor hereby gree, jointly and severally, to fully and unconditionally indemnify, defend and hold harmless the City from and against any judgments, losses, liabilities, damages (including consequential damages), costs and expenses of whatsoever kind or nature, including, without limitation, attorneys' fees, expert witness fees, and any other professional fees and litigation expenses or other obligations, incurred by the City that may arise in any manner out of or in connection with actions or omissions which result from the Owner's and/or the Sponsor's responses or documents provided pursuant to the terms of this Annual Owner's and Sponsor's Certification, including breaches of the representations and warranties herein contained.

IN WITNESS WHEREOF, the Owner and the Sponsor have executed this Annual Owner's and SOM CO Sponsor's Certification this \_\_\_\_ day of \_\_\_\_\_, \_\_\_\_.

Owner:

Sponsor:

Subscribed and sworn to before me this \_\_\_\_ day of \_\_\_\_\_, \_\_\_.

Notary Public

2219242008 Page: 40 of 47

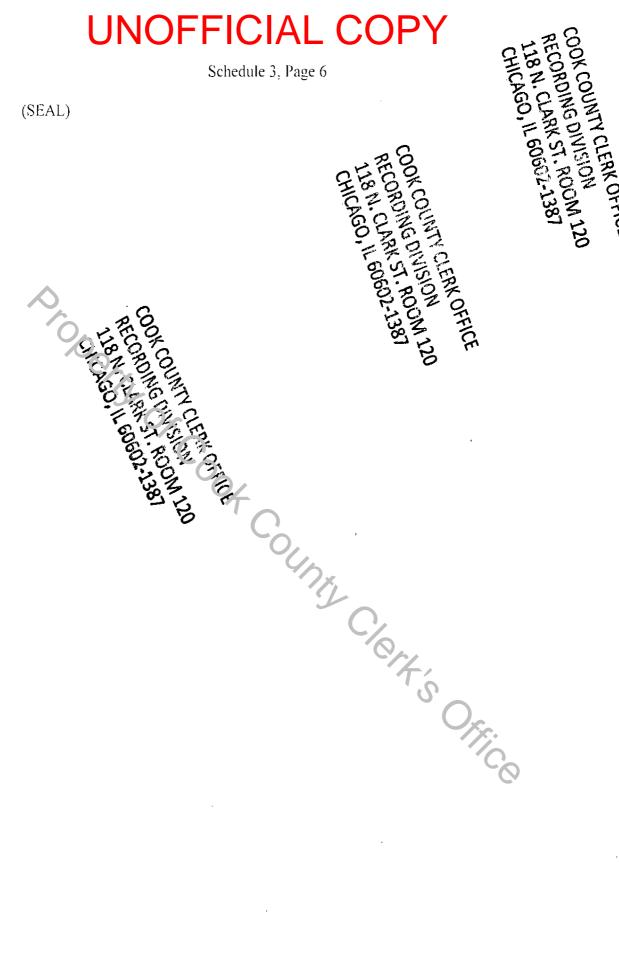
COOK COUNTY CLERK OFFICE

# UNOFFICIAL COP

Schedule 3, Page 6

(SEAL)

9



2219242008 Page: 41 of 47

# UNOFFICIAL CC

#### 1 EXHIBIT A

Owner: Sponsor: Mailing Address: Date of Regulatory Agreement: Project Name and No.: **Building Address:** Building Identification Number:

\*\*\*\*\*

1. Is the date of the attached Annual Report prior to the start of the Compliance Period for this Building? \_\_\_\_Yes \_\_\_No [check\_one]. If "Yes," do not complete (2) or (3) but go directly to (4). If "No," proceed to (2).

- Is the date of the attached Amoral Report later than the first October 1 following the end of the 2. Compliance Period for this Building Yes No [check one]. If "Yes," do not complete (3) but go directly to (4). If "No," proceed to (3).
- (a) Tax Credits Allocated to this Project. 3.
  - (b) Number of Residential Rental Units in this 30 Iding:

Studios \_\_\_\_\_ 1 Br \_\_\_\_ 2 Br 4 Br \_\_\_\_\_ 5 or more Br 3 Br \_\_\_\_\_

- Total Square Feet of space contained in Residential Renge Jnits in this Building: (c)
- Total Number of Residential Rental Units rented to Tax Credil Eligible Families: (d)

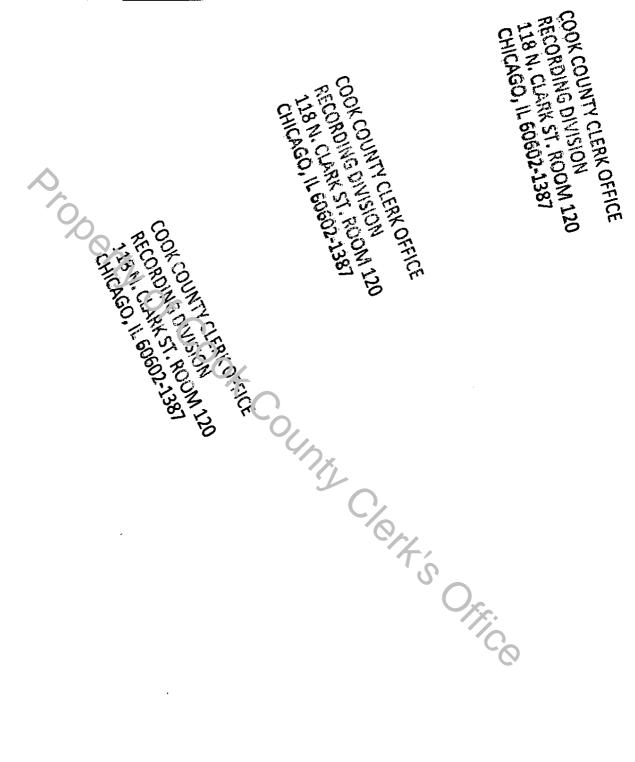
 Studios
 1 Br
 2 Br

 3 Br
 4 Br
 5 or more Br

4. (a) Note utilities paid by tenants:

> Note utilities paid by Owner for which tenants reimburse the Owner (b)

(c) For each Residential Rental Unit in the Project, provide the following from the most current Rent Roll (as of \_\_\_\_\_):



•

2219242008 Page: 43 of 47

# UNOFFICIAL COPY

	~~~~~~~~~~~~~~~~~~~~~~~~~~~~~~~~~~~~~~				3	
<u> 1 A X (</u>	CREDE	<u>l'eligible</u>	<u>: UNITS</u> :			
	<u>Unit</u>	Br	Rent	Square Footage	Family's Income	Family Size
						1
		···· · · · · · · · · · · · · · · · · ·				
		<b>N</b>		·		
		<u> </u>		•		
			J.			
					FDV LOW RICON	
	<u>HOM</u>	<u>2-A99191121</u>	<u> </u>	<u>KENTEDTU v</u>	ERY LOW-INCOM	<u>TE FAMILIES</u> :
	<u>Unit</u>	<u>Br</u>	<u>Rent</u>	Square Processe	Family's Income Famil	<u>y Size</u>
					<u> </u>	
					0	
				,	The second	
					C	2
						°r,
						S O
		·				- Tric
						0
			••			

2219242008 Page: 44 of 47

UNOFFIC	IAL COPY
---------	----------

	<u>IOME-AS</u>		<u> </u>		
<u>Unit</u>	<u>Br</u>	<u>Rent</u>	Square Footage	Family's Income	<u>Family Size</u>
	Ô				
	-00	0			· · · · · · · · · · · · · · · · · · ·
OTHER U	JN <u>ITS</u> :	T			
<u>Unit</u>	<u>Br</u>	<u>Rent</u>	Square Footage	Family's Income	Family Size
				<u> </u>	
				0	
				- Ny	
<u> </u>					C/
					- <del>Tr</del>
				nts by the Owne cess of the renta	r, directly or indirectly which requind rate?

5.

.

.

,

2219242008 Page: 45 of 47

### **UNOFFICIAL COPY**

Has the rent in any Low-Income Unit or Tax Credit Eligible Unit in the building 6. identified above increased since the filing of the previous Annual Report, or. if this Annual Report is the first Annual Report filed with respect to such building, has the rent been increased from the amounts projected during the construction period?

Yes

No \_\_\_\_\_

If Yes. please provide details.

How merry Low-Income Units or Tax Credit Eligible Units in this building are 7. now occupied by tenants that did not occupy such units at the time of the last Annual Report filed for this building?

- What steps did the Owner take on sure that the new tenants qualified as Low-8. Income Families or Tax Credit Eligible Families, as applicable?
- Have any Low-Income Families or Tax Credit Eligible Families been evicted 9. since the time of the last Annual Report or if this report is the first Annual Report filed with respect to this building, since the initial rent-up of this building? SOFF.

Yes \_\_\_\_ No

If Yes, please provide details.

Has any legal or administrative action been instituted by any Low-Income Family 10. or Tax Credit Eligible Family against the Owner?

Yes No

If Yes, please provide details.

11. Has any legal or administrative action been instituted by any City Department against the Owner or building within the last year, i.e. Building Code violations, non-payment of water/sewer bills etc.?

Yes \_\_\_\_\_

No \_\_\_\_\_

If Yes, please provide details.

12.

Has the Sponsor met the Material Participation requirement in the Project by means of an ownership interest in the Owner?

ہ \_\_\_\_ No Yes

If No, which of the following services has the Sponsor provided on a regular, continuous and substantial basis for more than 300 hours within the last year?

Personal services to tenants Personal services to prospective tenants Professional services to the Project

Please provide details of services indicated.

2219242008 Page: 47 of 47

### **UNOFFICIAL COPY**

1. Provide the total amount expended by the Owner in connection with the maintenance and repair of the building. Also, provide details regarding any expenditures made by the Owner for repair and maintenance of the building. Attach most current annual certified audit.

Signature	-
Name Typed	-
Title	-
Date .	ny Clert's
	Clark.
	SOFFIC
	Q

,