

FICIAL COF	Dγ	
Truet Company Average A. R. SONS: TC: MI Truet Company It sharon 10020	- DEPS-01 RECORDIN - THOULD TRAN 293	6 01/30/96 19452105 -96-078053
		THE SHE CHEY



· . ·



Property of Cook County Clerk's Office COOK COUNTY RECORDER 127211-96-* 50 + 2972 140015 1884 8086 05/08/86 11:18:00 99***S2\$**


A Country Clerk Office


•

:


:

Property or Coot County Clerk's Office










Property of Coot County Clerk's Office

•



Property of Coot County Clerk's Office

Personal Su

Se Alle Kultunki, Annalark Durk College

STATE OF

COUNTY OF

Appeared Clease Poergenets and Jo Ann Nuclearly Vice President & Trust Officer and Appleiant Trust Officer of Permany Bunk and Trust Conoper , and permanally but allowin builden and known to no to be authorized agents of the corporation that executed a regression of Roma and acknowledged the Assignment to be the ree and voluntary act and deed of the corporation, by sufficiency of its thylaws or by resolution of its board of directory, for the uses and purposes therein mentioner, and an oral second that they are sufficient to expense the Assignment and in fact ownersted the Assignment on be self of an corporation.

De milander start March & Concelle

Notary Publics in and for the Sinks of _1

the commission expires

LASER PRO, Reg. U.S. Par. & T.M. OR., Ver. 3 200 (c) 1998 OFT ProSer ACA, Inc. All rights reserved. M-G14 E3.20 F3.20 P3.20 EMERAL TOLLN RTO.OVLI



CORPORATE ACKNOWLEDGMENT

Alexander of The Act Act



Ŧ

553 7 1095

1

Property or Coot County Clerk's Office

IS A TEUE OF POINT Walle. 30: AFUOSDER OF DECD

96078053

LOT 40 - PROPOSED EMERALD HILLS - PHASE 1

THAT PART OF THE WEST HALF OF THE NORTHWEST QUARTER OF SECTION 22, TOWNSHIP 41 NORTH, RANGE 9 EAST OF THE THIRD PRINCIPAL MERIDIAN DESCRIBED AS FOLLOWS:

COMMENCING AT THE INTERSECTION OF A LINE 300 FEET WEST OF AND PARALLEL WITH THE EAST LINE OF THE WEST HALF OF THE NORTHWEST QUARTER OF SAID SECTION 22 WITH THE SOUTH LINE OF SCHAUMBURG ROAD AS TAKEN PER CASE NO. 92L50584; THENCE SOUTH 00 DEGREES 56 MINUTES 40 SECONDS WEST ALONG SAID PARALLEL LINE A DISTANCE OF 589.85 PEET; THENCE LEAVING SAID PARALLEL LINE AND RUNNING SOUTH 55 DEGREES 35 MINUTES 16 SECONDS WEST A DISTANCE OF 136.77 FEET TO THE FOINT OF BEGINVING; THENCE SOUTH 14 DEGREES 21 MINUTES 53 SECONDS WEST A DISTANCE OF 55.00 FEET; THENCE NORTH 75 DEGREES 38 MINUTES 07 SECONDS WIST A DISTANCE OF 147.00 FEET; THENCE NORTH 14 DEGREES 21 MINUTES 51 SECONDS EAST A DISTANCE OF 55.00 FEET; THENCE SOUTH 75 DEGREES 38 MINUTES 07 SECONDS EAST A DISTANCE OF 147.00 FEET TO SAID POINT OF BEGINNING IN COOK COUNTY, ILLINOIS.

LOT 43 - PROPOSED EMERALD HILLS - PHASE 1

THAT PART OF THE WEST HALF OF THE NORTHWEST QUARTER OF SECTION 22, TOWNSHIP 41 NORTH, RANGE 9 FAST OF THE THIRD PRINCIPAL MERIDIAN DESCRIBED AS FOLLOWS:

COMMENCING AT THE INTERSECTION OF A LINE 300 FEET WEST OF AND PARALLEL WITH THE EAST LINE OF THE WEST HALF OF THE NORTHWEST QUARTER OF SAID SECTION 22 WITH THE SOUTH LINE OF SCHAUMBURG ROAD AS TAKEN PER CASE NO. 92150584; THENCE SOUTH 00 DEGREES 56 MINUTES 40 SECONDS WEST ALONG SAID PARALLEL LINE A DISTANCE OF 589.85 FEET TO THE FOINT OF BEGINNING; THENCE LEAVING CALD PARALLEL LINE AND RUNNING SOUTH 55 DEGREES 35 MINUTES 16 SECONDS WEST A DISTANCE OF 116.95 FEET; THENCE NORTH 19 DEGREES 42 MINUTES 45 SECONDS WEST A DISTANCE OF 145.35 FEET; THENCE NORTHEASTERLY ALONG A CURVE CONCAVE NORTHWESTERLY, HAVING A RADIUS OF 60.00 FEET, VAVING A CHORD BEARING OF NORTH 53 DEGREES 53 MINUTES 53 SECONDS LIST FOR AN ARC LENGTH OF 34.33 FEET; THENCE SOUTH 52 DEGREES 29 MINUTES 29 SECONDS EAST A DISTANCE OF 148.95 FEET TO SAID POINT OF BEGINNING IN COCK COUNTY, ILLINOIS.

•

• .

بر به در م بر محرف •

Property of County Clerk's Office

LOT 44 - PROPOSED EMERALD HILLS - PHASE 1

THAT PART OF THE WEST HALF OF THE NORTHWEST QUARTER OF SECTION 22, TOWNSHIP 41 NORTH, RANGE 9 EAST OF THE THIRD PRINCIPAL MERIDIAN DESCRIBED AS FOLLOWS:

COMMENCING AT THE INTERSECTION OF A LINE 300 FEET WEST OF AND PARALLEL WITH THE EAST LINE OF THE WEST HALF OF THE NORTHWEST QUARTER OF SAID SECTION 22 WITH THE SOUTH LINE OF SCHAUMBURG ROAD AS TAKEN PER CASE NO. 92L50584; THENCE SOUTH OC DEGREES 56 MINUTES 40 SECONDS WEST ALONG SAID PARALLEL LINE A DISTANCE OF 476.48 FEET TO THE POINT OF BEGINNING; THENCE CONTINUING SOUTH 00 DEGREES 56 MINUTES 40 SECONDS WEST ALONG SAID PARALLEL LINE A DISTANCE OF 113.37 FEET; THENCE LEAVING SAID PARALLEL LINE AND RUNNING NORTH 52 DEGREES 29 MINUTES 29 SECONDS WEST A DISTANCE OF 148.95 FEET; THENCE NORTHERLY ALONG A CURVE CONCAVE WESTERLY HAVING A RADIUS OF 60.00 FEET, HAVING A CHORD BEARING OF NORTH 21 DEGREES 07 MINUTES 09 SECONDS ZAST FOR AN ARC LENGTH OF 34.33 FEET; THENCE SOUTH 85 DEGREES 16 MINUTES 14 SECONDS EAST A DISTANCE OF 108.19 FEET TO SAID POINT OF ELGINNING IN COOK COUNTY, ILLINOIS.

LOT 45 - PROFOSED EMERALD HILLS - PHASE 1

THAT PART OF THE WEST HALF OF THE NORTHWEST QUARTER OF SECTION 22, TOWNSHIP 41 NORTH, RANGE 9 EAST OF THE THIRD PRINCIPAL MERIDIAN DESCRIBED AS FOLLOWS:

COMMENCING AT THE INTERSECTION OF & LINE 300 FEET WEST OF AND PARALLEL WITH THE EAST LINE OF THE WEST HALF OF THE NORTHWEST QUARTER OF SAID SECTION 22 WITH THE SOUTH LINE OF SCHAUMBURG ROAD AS TAKEN PER CASE NO. 92150584; THENCE SCOIL OO DEGREES 56 MINUTES 40 SECONDS WEST ALONG SAID PARALLEL LINE & DISTANCE OF 395.06 FEET TO THE POINT OF BEGINNING; THENCE CONTINUING SOUTH OO DEGREES 56 MINUTES 40 SECONDS WEST ALONG SAID PARALLEL LINE A DISTANCE OF 81.42 FEET; THENCE LEAVING SAID PARALLEL LINE AND PUNNING NORTH 85 DEGREES 16 MINUTES 14 SECONDS WEST & DISTANCE OF 108.19 FEET; THENCE NORTHERLY ALONG & CURVE, CONCAVE WESTERLY HAVING & RADIUS OF 60.00 FEET, HAVING A CHORD BEARING OF NORTH 11 DEGREES 39 MINUTES 36 SECONDS WEST FOR AN ARC LENGTH OF 34.33 FEET; THENCE NORTH 61 DEGREES 57 MINUTES 01 SECONDS EAST A DISTANCE OF 105.09 FEET; THENCE SOUTH 66 DEGREES 33 MINUTES 07 SECONDS EAST A DISTANCE OF 25.35 FEET TO SAID POINT OF BEGINNING IN COOK COUNTY, ILLINOIS. Ō? 112471

. •

• • •

Property of Coot County Clerk's Office