Prepared by, Recording Requested by and Mali To: Annarita G. Piezza DOCUMENT MANAGEMENT NETWORK, INC. WALL STREET P.O. BOX 980 NEW YORK, NY 10263-0980 (212) 349-4440

97070665

DEPT-01 RECORDING

-\$169.50

97070663

T+0010 TRAN 7124 01/31/97 11:52:00

. \$3739 \$ BJ ★-97-070663 COOK COUNTY RECORDER

ILLINOIS

BLANKET #:

In Presence of

BLANKET ASSIGNMENT OF MORTGACES

Know that AVONDALE FEDERAL SAVINGS BANK, a federally chartered savings bank, whose address is 20 North Clark Street, Chicago, L. 60502, "Assignor", in consideration of TEN DOLLARS (\$10,90) and other good and valuable consideration, paid by LA SALLE NATIONAL BANK, AS TRUSTEE FOR AVONDALE HOME EQUITY LOAN TRUST 1996-1, a national banking association, whose address is 135 S. LaSalle Street, Suite 1740, Chicago, IL 60674-4105, "Assignee", does hereby grant, hargin, sell, assign, transfer and convey unto the Existingnee the following described MORTGAGES, duly recorded in the office of real property records in the County of COOK, Strete of ILLINOIS, together with the indebtedness or obligation described in said instruments, and the monies due and to grow due thereon with the interest, as follows:

SEE EXHIAT "A"

The Assignor hereby adopts the facsimile endorsement of the Notes and authenticates the same as if the Notes were manually signed and endorsed by the Assignor.

To have and to hold the same unto the Assignce, and to the successors, legil representatives and assigns of the Assignce forever.

This Assignment is made without recourse to Assignor and without representation or y ar anty by Assignor, express or implied.


IN WITNESS WHEREOF, the Assignor has bereunto set its hand this 26th day of November, 1996.

AVONDALE FEDERAL SAVINGS BANK

inia G. Pizza

Its: Attorney-In-Fact





State of	NEW YORK)	
County of	NEW YORK)	

The undersigned, a notary public in and for above-said County and State, does hereby acknowledge that Annarits G. Pizzza, Attorney-In-Fact for AVONDALE FEDERAL SAVINGS BANK, personally appeared before me this day, and being by me duly sworn, says that she, being informed of the contents, voluntarily executed the foregoing and annexed instrument for and on behalf of such entity.

.

Witness my hand and official seal, this 25th day of November, 1996.

37070062

Ħ.


17

My Commission Expires

FEN D. BRADLE State of Na 018R5058465 id in New York Co n And A. 1h

Sot County Clark is Office This document was prepared by Annarita G. Piazza. Document Management Network, Inc., 67 Liberty Street, New York, NY 10005.

BLANKET #:



STATE: IL

EXHIBIT "A"

UNOFFICIAL COPY

LOAN #1: 1500040017327

LOAN #2: 99779115148

COUNTY: COOK

LEORIGAGOR/TRUSTOR: SHLEMON D. KANNO AND BADRIE KANNO, AS JOINT TENANTS, HIS WIFE

MORTGAGEE/BENEFICARY: AVONDALE FEDERAL SAVINGS BANK

DATE OF MORTGAGE/DEED OF TRUST: #31/53

AMOUNT: \$41,000.00

RECORDED DATE 9/7/95

INSTRUMENT # 93597680

97070663

14

. مشتقی

PROPERTY ADDRESS: 67% N. KOSTNER, LINCOLNWOOD, IL 60646


PARCEL/PERMANMENT TAX ID 10-34-325-007 VOL 129

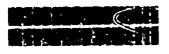
LEGAL DESCRIPTION.

LOT 61 IN BRYNHOOD SUBDIVISION, BIDNG A SUBDIVISION IN THE EAST 1/2 OF THE HORAREAST 1/4 OF THE SOUTH MEST 1/4 OF SECTION 34, TOWNSHIP 41 NORTH, RANGE 13, HAST OF THE THIRD /R NCIPAL MERIDIAN, IN COOK COUNTY, ILLINOIS.

• (

1.2





STATE: IL

COUNTY: COOK

97070663

EXHIBIT "A"

LOAN #1: 1300040017335

LOAN #2: 99779315155

MORTGAGOR/TRUSTOR: CRAIG H. MARTIN AND BRENDA L. MARTIN, HIS WIFE

MCKTCAGEE/BENEFICARY: AVONDALE FEDERAL SAVINGS BANK

DATE OF PORTGAGE/DEED OF TRUST: \$/31/55

AMOUNT: \$15,000.00

RECORDED: DATE

INSTRUMENT # 95603176

PROPERTY ADDRESS: 70 RUSSET LN., STREAMWOOD, IL 49187

PARCEL/PERMANMENT TAX ID # ... #5-23-418-018-0000

LEGAL DESCRIPTION (1 of 1):

LOT 647 IN NOVELAND MELGENES WIT 7, MELNE & GRAPT OF THE MELLE DECIDENT 41 MELGENESS AND 26, TOVELAND 41 MELGENES, BANKS &, MART 69 THE MELLE NEER'S OFFICE MERIDIAN, ACCORDINE TO ISM PLAT THEMA. MECONDUCT IN NOVEMBER 38, 1953 AS DOCUMENT DIMENSI IN SOUTH THE SOUTH IN THE SOUTH INTO SOUTH IN THE SOUTH IN THE SOUTH IN THE SOUTH INTO SOUTH IN THE SOUTH INTO SOUTH IN THE SOUTH INTO SOUTH IN THE SOUTH INTO SOUTH

Property of County Clerk's Office



STATE: IL

1066

COUNTY: COO%

EXHIBIT "A"

LOAN #1: 1500340017368

LOAN #2: 99779115189

MORTGAGOR/IRUSTOR: JOHN O. BLACK AND ANITA L. BLACK, HIS WIFE, AS JOINT TENANTS

MORTCAGEE/BENEFICARY: AVONDALE FEDERAL SAVINGS BANK

DATE OF MORTGAGE/DEED OF TRUST: \$/31/95

AMOUNT: \$25,000.00

RECORDED: DATE 9/1/95

INSTEUMENT .


95597419

PROPERTY ADDRESS: 11725 G. KILDARE, ALSIP, SL 60658

PARCELPERMANMENT TAX ID (24-32-624-043V246

LEGAL DESCRIPTION (1 of 1):

LOT 35 AND THE MONTH 4 PRET OF LOT 34 EN FIFTH ADDITION TO LINE CHART MANOR, BEING A SUBDY FISION OF PART OF THE SOUTHEAST 1/4 OF SECTION 22. TOKANLY 37 NORTH, HARME 13, HAST OF THE THIRD FRINCIPAL MERIDIAN, ACCORDING TO THE FLAN THERMOF ENCODED MAKCH 26, 1959-AR DOCTMENT 17492091, IN COOK COUNTY, MILLINDIS.





STATE: IL

EXHIBIT "A"

COUNTY: COOK

LOAN #1: 1590(\$017418

LOAN #2: 99779115239

MORTGAGOR/TRUSTOR: DON A. YEE AND DONNALYN V. YEE, HIS WIFE, AS JOENT TENANTS

MORTGAGEE/BENEFICARY: AVONDALE FEBERAL SAVINGS BANK

DATE OF MERTGAGE/DEED OF TRUST: 9/1/95

RECORDED: DATE

9/8/95

INSTRUMENT #

Ś

11

9707066:

PROPERTY ADDRESS: SJAR M. CICERO AVE., CHICAGO, IL 60630


PARCEL/PERMANMENT TAX ID #: 13-8-311-861-6090

LEGAL DESCRIPTION (1 of 1):

LOT 193 (RECEPT THE SOUTH 2 FEBT THE (3)) IN MINORS'S FOREST CARDING BRING A SOUDIVISION OF LOTS 1, 2, LNS 5 26 SCHOLVISICS OF THE BAST 35.63 ACRES OF THE SCHEMMER FALCTIONAL 1/4 OF FALCTIONAL SUCCESS 3, TONNESS 46 ROBIN, RANGE 13, MAY OF THE WITH FALCTED MARINE, IN COOR COUNTY, ILLINOIS.



Property of County Clerk's Office



STATE: IL

COUNTY: COOK

EXHIBIT "A"

LOAN #1: 1500040017452

LOAN #2: 99779115262

97070663

MORTGAGOR/IRUSTOR: STUART BENINGTON, AN UNMARBIED PERSON NEVER MARRIED

MCRTGAGEE/BENEFICARY: AVONDALE FEDERAL SAVINGS BANK

DATE OF MORTGAGE/DEED OF TRUST: 9/1/95

.

AMOUNT: \$11,250.00

RECORDED:

9/14/95

INSTRUMENT # 95618065

PROPERTY ADDRESS: 1212 N. LASALLE # 1202, CHICAGO, IL 69610

PARCEL/PERMANMENT TAX ID #. 17-84-221-015/019 VOL

LEGAL DESCRIPTION (1 of 1):

PARCHE AT UNIT NO. 1203 TOCHTERE THAT AN UNDIVIDED PERCHT INTERACT IN THE COMMON MEMORINE IN LANALLE PROVING RECEIPTING CONSIGNATIONS, AS DELIMINATED AND DEPINED IN THE DECLAY/THON RECORDED AS DOCUMENT NO. 93247587, IN MATTERNET 3/4 OF SECTION 4, TANKEIP 19 NOSTE, RANKE 14, EAST OF THE THIRD PRESCURAL EMEDINE, IN 1005 COUNTY, INSTRUM.

PARCEL 3: EARNEMPT FOR SUPPORT, METRY, TEXENS 725 MERCH, CONSUM MALLS, FLOORS CHILINGS, STILIVIES AND MENOACHAPTS FOR THE PROMPT OF PARCEL 1 AS SET FORES IN THE GRAFT AND RESERVATION OF MAINSSI'S, RECORDED AS DOCUMENT 33247515.

Property of County Clerk's Office

1.467. Augers



STATE: IL

Ŧ

97070663

COUNTY: COOK

EXHIBIT "A"

LOAN #1: 150000017467

LOAN #2: 99779115288

MORTGAGOR/TRUSTOR: SUN YEON HWANG AND JUNG-BAN HWANG, HIS WIFL, AS JOINT TENANTS

MOKICAGEE/BENEFICARY: AVONDALE FEDERAL SAVINGS BANK

DATE OF MUST GAGE/DEED OF TRUST: 1125

AMOUNT: \$32,800.00

RECORDED: DATE

9/8/95

INSTRUMENT #

"7;

Ť

- :-

PROPERTY ADDRESS: 3545 7 MARINE SR., NORTHBROOK, IL 69062

PARCEL PERMANMENT TAX ID #: 45-307-665 VOL.131

LEGAL DESCRIPTION (1 ef 1):

LOT 32 IN LONDTHIN SUBDIVISION, UNIT DD. 1, A SUBDIVISION OF THE NORTHNEST 1/4 OF THE SOSTERINGT 1/4 OF ALCTION 5, SUMMERT 42 MORTH, RANGE 12, HAST OF THE TEXED FRINCIPL, MAIDIN, (BECHAT THE BORTH 940.93 FREE TEXEBOR) IN COOK COURTY, ELLIPOTE.



Property or Cook County Clerk's Office

State See

	: S.	w <1	; j l	
Į .		- -	1	ſ

STATE: IL

いつのうちょう

COUNTY: SEOK

EXHIBIT "A"-

LOAN #1: 1500040017491

LOAN #2: 99779115312

MORTGAGOR/TRUSTOR: PAUL R. MURPHY AND DENISE J. MURPHY A/K/A WINISE J. DRONG, ED WIFE, AS JOINT TENANTS

MORT GACEE/BENEFICARY: AVONDALL FEDERAL SAVINGS BANK

DATE OF MERTGAGE/DEED OF TRUST: 9/1/95

AMOUNT: 517,100.00

RECORDED: DATE 9/19/95

INSTRUMENT # _____95631929

2070561

RE-RECORDING INFORMATION: DATE 5/1/96

<u>INSTRUMENT #</u> \$

PROPERTY ADDRESS: 16807 S. SAYRE AVE., TOURY PARK, IL 60477

PARCEL/PESMANMENT TAX ID #: 28-30-106-016 V34

LEGAL DESCRIPTION (1 of 1):

THE MORTH 34 FETT OF LOT 11 AND THE SOUTH 32 NEET OF LOT 12 IN BLOCK 5 IN ELMORE'S ONE FARE AVER STATES, ANDRA A SUBDIVISION OF THE MORTHWEST 1/4 OF SECTION 30, FROMEND 36 NORTH, RANGE 13, HAST OF THE THIRD FRINCIPAL MERICANS, (EXCEPT THAT PART OF PERICHAR DITCH CONVERED BY DOCIMENT NUMBER 177150) IN COOK COURT, ILLINOIS.



÷ , ; ,

Property or Cook County Clerk's Office

	تربي ا		
4.	i		

STATE: IL

フロフロららる

EXHIBIT "A"

COUNTY: COOK

LOAN #1: 1500040017517

LOAN #2: 99779115338

MORTGAGOR/TRUSTOR: RICHARD KOCH AND SUSAN KCCH, HIS WIFE, AS JOINT TENANTS

MORTGAGEE/BENEFICARY: AVONDALE FEDERAL SAVINGS BANK

DATE OF MCPTGAGE/DEED OF TRUST: 9/1/95 - AMOUNT: \$18,000.00

RECORDED:

DATE 9/8/95 INSTRUMENT # 95693173


97070663

PROPERTY ADDRESS: \$24 BIG BTON LN., SCHAUMBURG, IL 60173

PARCEL/PERMANMENT TAX ID #: 07-14-117-007-1102 (V187)

LEGAL DESCRIPTION (1 of 1):

UNIT 18-F TOGNTHER WITT ITS SECURATE PERCENTION INTRACT IN THE COMMON BLANSHITS IN WEATSHEFTING MORES, COMPONENTION AS DELIGHATED AND DEPIMET IN THE DECLARATION RECOUND AS DOCUMENT NO. 25238865, OF SECTION 14, TOWNNERP 41 NORTH, EASE 16, MART OF THE THIRD FRINCIPAL MERIDIAN, IN COOR COUNTY, ILLIGNIC,





STATE: IL

066

COUNTY: COOK

EXHIBIT "A"

LOAN #1: 1500040017533

UOAN #2: 99779115353

MORTGAGOR/TRUSTOR: RUTH BIERL AND CARMEN ZAK MANNO, HER HUSBAND, AS JOINT TENANTS

MORICAGEE/BENEFICARY: AVONDALE FEDERAL SAVINGS KANK

DATE OF PRORTGAGE/DEED OF TRUST: 9/1/95

RECORDED:

DATE 9/8/95

Ξ

INSTRUMENT #

Mr. CE

97070663


AMOUNT: \$46,000.00

PROPERTY ADDRESS: 1112 M. DEVERLY LN., ARLINGTON HEIGHTS, IL 665

PARCEL/PERMANMENT TAX ID #: A5-20-413-046

LEGAL DESCRIPTION (1 of 1):

LOT 46 IN BLOCK 3, IN ABLINGTON GRAME, MEINE A SUBLIVISION OF BOUTHERST 1/4 OF THE BOUTHERST 1/4 OF STATION 20, TOMMERSP 42 HORTE, BANGE 11, BANT OF THE THIRD PRINCIPAL MERITAR. IN COOK COMPTT, ILLINOIS, ACCORDING TO PLAT THEREOF SDOLPTUNE IN THE OFFICE OF THE REGISTRAR OF TITLES OF COCK COUNT, ILLINOIS, OF DOCUMENT MEMBER 1498517.





STATE: IL

174463

EXHIBIT "A"

LOAN #1: 1538946017558

LOAN #2: 99779115379

COUNTY: COOK

MORTGAGOR/TRUSTOR: ALLIANDRO V. CRUZ AND ANN CRUZ, HIS WIFL, AS JOINT TENANTS

MORICAGEE/BENEFICARY: AVONDALE FEDERAL SAVINGS BANK

DATE OF MORTGAGE/DEED OF TRUST: 9/1/95

AMOUNT: \$39,600.00

RECORDED: DATE 9/11/95

INSTRUMENT #

57070662

PROPERTY ADDRESS: JOZ UANWOOD AVE., WILLOW SPRINGS, IL 60480

PARCEL/PERMANMENT TAX ID #: 12-33-418-001, VOL 84

LEGAL DESCRIPTION (1 of 1):

LOT & IN BLOCK SO IN MOONT FORMET, IN DECISION 35, TONNELLY 38 NORTH, RANGE 13, HAST OF THE TEXED FRINCHAL WARDDIAN, IN COOR CONNET, ILLINDIS.

Property of Cook County Clerk's Office

A HIVING



ほうひうひももろ

EXHIBIT "A"

COUNTY: COOK

LOAN #1: 1500040017574

⁻⁻⁻LOAN #2: 99779115395

MORTGAGOR/TRUSTOR: CESAR M. ALBA, AN UNMARRIED PERSON

MORTGAGEE/BENEFICARY: AVONDALE FEDERAL SAVINGS BANK

DATE OF MORTGAGE/DEED OF TRUST: 9/5/95

AMOUNT: SZI

RECORDED DATE

9/14/95

INSTRUMENT = 95618471


97070663

PROPERTY ADDRESS: 6177 N, SEELEY, CHICAGO, IL 66659

PARCEL/PERMANMENT TAX 10 / 14-06-121-011-1070

LEGAL DESCRIPTION (1 #1;

UNIT 3-C BURLDONG COURSY-3 TOCHETHER WITH IT UNGIVIDED MERCENTAGE INTEREST IN THE COMMON READENTS IN NORWOOD COURTE COMPONENT AS DELEMENTED AND DEFINED IN THE DECLARATION RECORDED AS DOCUMENT P.3. 25211651, IN SOUTHEAST 14 OF THE NORTHWEST US OF SECTION 6, TOWNSHIP 40 NORTH, MARKEN 14, EAST OF THE THIRD PRINCIPAL MERIDIAN, IN COOR SOURTY, RELENCES.



STATE: IL

070665

COUNTY: COOK

3

EXHIBIT "A"

UNOFFICIAL COPY

LOAN #1: 1500040017599

LOAN #2: 99779115411

MORTGAGOR/TRUSTOR: ALBERT L. HOWARD, JR. AND STELLA HOWAND, HIS WIFE, AS JOINT TENANTS

MORTGAGEE/BENEFICARY: AVONDALE FEDERAL SAVINGS DANK

DATE OF MORTGAGE/DEED OF TRUST: 9/5/95

AMOUNT: \$11,000.00

RECORDE'S: DATE 9/12/95

INSTRUMENT # 95611148

 $\sim_{i^{-}}$

97070663

PROPERTY ADDRESS: 341 S. 13TH AVE., BEOADVIEW, IL 60153


PARCEL/PERMANMENT TAX ID #: 15-22-212-027V171

LEGAL DESCRIPTION (1 of 1):

THE SOUTE SO FERT OF THE NORTH 280 FERT OF LOT 85 (EXCEPT THAT FART THERROF FALLSHO IN (MARKES) IN MODADVIEW SUBDIVISION IN SECTION 22, NORTH 39 MORTH, RANNE 12, EAST OF THE THIRD PRINCIPAL NERIOIN, IN COOR CONST'S, ILLINOIS.

Perill of County Clerk's Office

i



STATE: IL

COUNTY: COOK

EXHIBIT "A"

LOAN #1: 1500040017616

LOAN #2: 99779115445

97070661

MORTGAGOR/TRUSTOR: JUDITH ANN TSAMIS, AN UNMARRIED PERSON

MURIGAGEE/BENEFICARY: AVONDALE FEDERAL SAVINGS BANK

DATE OF HORTGAGE/DEED OF TRUST: 9/5/95 AMOUNT: \$10,000.00

RECORDED:

DATE 3/28/95 INSTRUMENT # 95657018

·-- `---


PROPERTY ADDRESS: 23.5 N. SAYRE UNIT F, CHICAG

PARCEL/PERMANMENT TAX ID #. 13-31-102-023-1006 VOL

LEGAL DESCRIPTION (1 of 1):

UNIT Y TOGRTENA WISH ITS DESIGNATION IN CONTRACT AND SHATTED AND SHATTED IN THE BLANDATES IN SATER GARGENE COMPONENTS AND DELIGNATED AND SHATTED IN THE DECLARATION EDGOROMY AS DOCUMENT NO. STYLEDAL, DE MORTE 1/2 OF THE MURTIMENT 1/4 OF SECTION 31. WIMMENTS 48 CARTE, RANNE 13. HAVE OF THE TIME FRANCISAL MELIDIAN, IN COOR COUNTY, ILLIADIS.

~



STATE: IL

プロプロもちょ

EXHIBIT "A"

UNOFFICIAL COPY

COUNTY: COOK

LOAN #1: 1500040017657

LOAN #2: 95755566

MORTGAGOR/TRUSTOR: PETER BUKOWSKI AND ANNA BUKOWSKI, HIS WIFE, AS JOINT TENANTS

.

MOPT GAGEE/BENEFICARY: AVONDALE FEDERAL SAVINGS BANK

DATE OF MORTGAGE/DEED OF TRUST: 9/2/95

5**M**0

<u>-MOUNT:</u> \$60,200.00

RECORDED: DATE 9/12/95

INSTRUMENT # 95611436

Ş


02020603


PROFERTY ADDRESS: 1561 LARCE DR., MOUNT PROSPECT, IL 60056

PARCEL/PERMANMENT TAX ID #: 05-24-310-912 V.233

LEGAL DESCRIPTION (1 ef 1):

LOT 49 IN BRICHEAN MANOR THERD ADD COMM UNIT NO. COM, REINS A SUNDIVISION IN DESCONTAMENT COARTNE 01 26, TONNELD 40 NOMER, RANOR 11, MAST OF THE SELED PRINCIPAL MERIDIAL, ACCOMPTING TO PLAT TENERNOV ENCISTMENED IN THE OFFICE OF THE REGISTER OF TITLES OF COOK SERVIT, ILLINDIF, ON AFRIL 10, 1965 AS DOCUMENT WE MER 2166275.





STATE: IL

9707066

EXHIBIT "A"

LOAN #1: 1500040017665

LOAN #2: 99779115494

COUNTY: COOK

MORTGAGOR/TRUSTOR: BLATRICE HANDLEY, AN UNMARRIED PERSON

MCKTGAGEE/BENEFICARY: AVONDALE FEDERAL SAVINGS BANK

DATE (F) MORTGAGE/DEED ON TRUST: 9/6/95

ALYOUNT: 524,000 00

RECORDED: DATE 9/12/35

INSTRUMENT #

Ť,s

120208/63

PROPERTY ADDRESS: 11441 S. CORLESS, CELEAGO, IL 66617

PARCEL/PERMANMENT TAX TO (:) 2414/101/020 VOL.200

LEGAL DESCRIPTION (1 of 1):

LOT 37 IN MLOCK 1 IN FIRST ADDITION 7. THE CRIMINAL TOWN OF FULLWAR, MEXING & SUBDIVISION OF THE WHAT 363.7 / ST OF THE MOUTH 1/2 OF THE MORTE 1/2 OF THE MORTHCHET 1/4; ALGO THE FORT 363.7 FROM OF THE MORTH 1/4 OF THE SOUTH 1/2 OF THE MORTHWRIT 1/4 OF TALD ENCINE 34, ALL IN TORNERITY 37 MCRIM, RANGE 14, MANT OF THE SITE SEINCIPAL MERIDIAN, IN COOK COUNTY, TALINOIS.

Property of Coot County Clerk's Office

Culur:

STATE: IL

シフロフロらら

COUNTY: COCK

EXHIBIT "A"

UNOFFICIAL COPY

LOAH #1: 1500040017673

LOAN #2: 99779115502

MORTGAGOR/TRUSTOR: IDA ALLEN AND JACK ALLEN, EER HUSDARD, AS JOENT TENANTS

MURTGAGEE/BENEFICARY: AVONDALE FEDERAL SAVENCS BANS

DATE OF MERTGAGE/DEED OF TRUST: \$16/95

AMOUNT: \$39,100.00

RECORDED

DATE 9/12/95 INSTRUMENT # 95611151

int's Office

9707066.

PROPERTY ADDRESS: 14043 CHAMPLAIN, DOLTON, IL 60419

PARCEL/FERMANMENT TAX ID #: 57-18-223-045V202

LEGAL DESCRIPTION (1 of 1):

ALL OF LOT 17 AND THE COUTE 18 FIRS (# 107 18 IN MACK 1 IN CALCHET SINGLY CHITCH FIRST MEDITICH, (#108 & SUBSIVICION IN THE ENT 1/2 OF THE MONTHERT 1/6 OF SUCCESS 16. TOWNERS IN THE 14, ENT OF THE TELED PRINCIPAL MENIDIAN, (# 1000 COUNT, ILLINOIS.



Property of County Clerk's Office

100101

STATE: IL

EXHIBIT="A"

COUNTY: COSE

LOAN #1: 1500040017707

LOAN #2: 99779115555

MORTGAGOR/TRUSTOR: TAE SU JUNG AND JUNG AE JUNG, HIS WIFE, AS JOINT TENANTS

MORT JAGEE/BENEFICARY: AVONDALE JEDERAL SAVINGS BANK

DATE OF MONTGAGE/DEED OF TRUST: 9/6/55

AMOUNT: \$38,000.00

RECORDED:

DATE 9/13/95

INSTRUMENT S


PROPERTY ADDRESS: 901 N. COVY DR., PALATINE, IL 60069

PARCEL/PERMANMENT TAX ID #: 02 03-452-044-1031, VO

LEGAL DESCRIPTION (1 of 1):

CHIT 901C WITH AN UNDIVIDED PRE-THAT INTO 24 IN THE COMMON HIMMANTS IN THE RIDDEN COVE CONDONINITIES, 25 DELIAMATED AN DEFINED IN THE DECLARATION RECORDS: AS DOCUMENT NO. 90-877 93, 28 THE SOUTHMENT 1/4 OF THE SOUTHERST 1/4 OF SECTION 9, TONESHID 42 CONT., RANTE 10, ENGT OF THE THIRD PRINCIPAL MERIDIAN, IN COCK COUNTY, VALUES.

Property of Coot County Clerk's Office



STATE: IL

70663

Ś

COUNTY: COOK

EXHIBIT "A"

LGAN #1: 1500040017723

LOAN #2: 99779115551

MORTGAGOR/TRUSTOR: DOSINA EBERLEIN, AN UNMARRIED FERSON, DIVORCED AND NOT SINCE REMARRIED

MORIGAGEE/BENEFICARY: AVONDALE FEDERAL SAVINGS BANK

DATE OF MURTGAGE/DEED OF TRUST: 9/6/95 AMOUNT: \$30,000.00

RECORDED:

DATE 9/12/95 INSTRUMENT # 95611150

Orrice -


7070663

ENOPERTY ADDRESS: 1701 S. GREEN MEADOWS, STREAMWOOD, E. 48107

PARCEL PERMANMENT TAX ID # 06-13-445-020 VOL 60

LEGAL DESCRIPTION (1 of 1):

LOT 463 IN GLANEROOK UNIT 40. 6, BRILLA & BUNDITVION OF PART OF THE BOUTH 1/2 OF ENCRICH 13, TONNERIN 41 MARKE, MANNE 9, MART OF 108 20100 PRINCIPAL MERIDIAN, ACCORDING TO THE MAR CANENOC MEDICHION ON POVERING 3, 1969 AN ECCURATE MEMBER 21002910, 17 COCK COURTY, MAINTEE.



STATE: IL

97070663

EXHIBIT "A"

LOAN #1: 1500040017731

LOAN #2: 99779115569

COUNTY: COOK

MORTGAGOR/TRUSTOR: UMBERTO MANCENI AND IRENA MARTA MARCENI, HIS WIFE, AS JOINT TENANTS

MORTGAGEE/BENEFICARY: AVONDALE FEDERAL SAVINGS RANK

DATE OF /ACRTGAGE/DEED OF TRUST: 9/6/95

AMOUNT: \$61,800.06

RECORDED: DATE

9/12/95

INSTRUMENT # 95611152


~

PROPERTY ADDRESS: 4213 1. OKETO AVE., NORRIDGE, IL 60634

PARCEL/PERMANMENT TAX ID #. 12-13-423-012 VOL 137

LEGAL DESCRIPTION (1 of 1):

LOT 12 IN WALTER SASE FUEDIVISION OF AN WHAT 1/2 OF THE SOUTH 1/2 G THE MORTHRANT 1/4 OF THE SOUTHERST 1/4 /2 ENCIRCUS 1.5. SUMMERINE 48 SURTH, RANGE 12, BAST OF THE THIRD FRINC/22 MUNICIPAN, IN COOK COUNTY, ILLINKIN.



UNOFFICIAL	
STATE: IL EXHIBIT	COUNTY: COOK
LOAN #1: 1509040017764 MORTGAGOR/TRUSTOR: JOHN J. KARRAS, AN I	LOAN #2: 9977525593
MCATI)AGEE/BENEFICARY: AVONDALE FEDER	AL SAVINGS BANK
DATE OF MORTGAGE/DEED OF TRUST: 9/6/95 RECORDED: DATE 9/12/95	AMOUNT: \$42,569.99 INSTRUMENT # 95611149

• 1

- 2

·= ..

7070663

PROPERTY ADDRESS: 12 % N. BEACH AVE., LA GRANGE, IL 68525

2

PARCEL/PERMANMENT TAX ID 1 25-28-421-601 VOL 173

LEGAL DESCRIPTION (1 of 1):

·97070663

LOT 170 IN RUM TERACE STREDIVISION OF THE INFE 1/2 OF THE SOUTHERS'S 3/4 (SECREPT THE WEST 10 MODE TERRITOR / A SUCTION 38. TOWNNELD IS HORTH, RANKE 13. BAST OF THE THIRD PRINCIPL. RETTORNE, IN COSE CONNEY. 11.1.10018.



Property or Coot County Clerk's Office


The street

UNOFFICIAL COPY ι. STATE: IL COUNTY: COOK EXHIBIT "A" LOAN #1: 1500040017772 LGAN #2: 99779115681 MORTGAGOR/TRUSTOR: SEOX TAE KIM AND HAS SUNG KIN, HIS WIFE MOPTGAGEE/BENEFICARY: AVONDALE FEDERAL SAVINGS FANK DATE OF MORTGAGE/DEED OF TRUST: 9/5/95 AMOUNT: \$30,000.00 RECORDED. DATE INSTRUMENT # 9/13/95 95614649 66:4 N. HARDING, LINCOLNWOOD, IL 60645 PROPERTY ADDRESS: LEGAL DESCRIPTION (1 of 1): بتسيير R SOUTH 15 YHET TIME OUT SOT 16 MID THE SOUTH 20 YET LAT 15 (HECHYT THE SOUTH 15 MHET THE BOOT OF LOT 17 XH BLOCK 30 XH LEPSCLE AVER 43 ZAION OF CH205 13, PART OF THE WHETH 1/2 OF THE BOOM 10 41 NORTH, MILEE 13. MARY OF THE VERSO PERSONAL MERIDIAN, ACCU TO THE FLAT TEMPERT RECORDS: PERSONNY 11, 1977 AS DOCUMENT MO ACCORDENTS 9548461, IN COOK COUNTY, ILLENDLS. ά_ś C IFF. 97070663

マブンデロししょう

- 2

Property of Coot County Clerk's Office



STATE: IL

070663

COUNTY: COOK

EXHIBIT "A"

LOAN #1: 1580040017822

LOAN #2: 95 115650

6

5

MORTGAGOR/TRUSTOR: BARBARA M. FRITSCH AND FETER J. FRITSCH

MCATUAGEE/BENEFICARY: AVONDALE FEDERAL SAVINCS BANK

DATE OF WORTGAGE/DEED OF TRUST: 9/7/93

AMOUNT: \$100,000.00

RECORDED: DATE 9/14/95

INSTRUMENT # 95610871

PROPERTY ADDRESS: SO'LS, MAMLIN, PARK RIDGE, IL 60068

PARCEL/PERMANMENT TAX ID 4: 2-34-465-013V96

LEGAL DESCRIPTION (1 J1):

LOT 5 IN TALCOTT ROAL ADDITICS NO.1 % MARY PIDER, MEDIN A SUBJYTICS OF PART OF LOT 6 OF COUNTY CLAME'S DIVIDURE OF THE MARY 1/2 2 SECTION 34, TOMMENTE 41 MOZINE, NAME 14 VALUE OF THE SECTION PREDICTION. MERIDIAN, IN COOR COUNTY, ILLESSOIS.

Property of County Clerk's Office

States Da



STATE: IL

COUNTY: COOK

EXHIBIT "A"

LOAN #1: 1500640017848

LOAN #2: 99779115684

BYONG SIK KIM AND SOO YOUNG LEE, HIS WIFE, AS MORTGAGOP TRUSTOR: JOINT TENANTS

MORT GAGEE/BENEFICARY: AVONDALE FEDERAL SAVINGS BANK

DATE OF ACATGAGE/DEED OF TRUST: 9/1/95

AMOUNT: \$12,009.00

RECORDED: DATE 9/12/95

5

INSTRUMENT # 95611438

1807 IL WOOD LANE, KOUNT PROSPECT, IL 60056 PROPERTY ADDRESS:

PARCEL/PERMANMENT TAX ID #: 13/25/115/064 VOJ_133

LEGAL DESCRIPTION (1 of 1):

LOT 182 IN MALCORN HALLS, SECOND MOUSTICH UNIT MESSER 3, SUING & SUBDIVISION OF PART OF THE SOUTHWEST 1/4 OF THE NORTHWEST 1/4 OF SECTION 25, TORREELP 42 MORTH, BANCH 24, BOST OF THE TELDO PRINCIPAL OFFICE MERIDIAN, IN COOL COUNTY, ILLINOIS.

Property of County Clerk's Office



STATE: IL

タブロブロもらう

COUNTY: COOK

EXHIBIT "A"

LOAN #1: 1500040617889

LOAN #2: ~779115734

MORTGAGOR/TRUSTOR: MARRICE D. COVERSON, DIVORCED AND NOT SINCE REMARRIED ALSO KNOWN AS MARRICE COVERSON

MORTGAGEE/BENEFICARY: AVONDALE FEDERAL SAVINGS BANK

DATE OF MOPTGAGE/DEED OF TRUST: 9/7/95 AMOUN

AMOUNT: \$19,000.00

RECORDED: DATE 10/4/95

INSTRUMENT # 9567275.9

206


PROPERTY ADDRESS: SZA

SZA: & ADRNELL, CHICAGO, IL 60615

PARCEL/PERMANMENT TAX ID #: 28-12-111-923-1965 VOL

LEGAL DESCRIPTION (1 of 1):

UNIT 5341-2 TOURTERS WITH ITS WEDIVING PERCENTAGE INTERSET IN THE COMMON SERVICES IN 5331-5341 SOUTH COLLEGE OF SL CONSERVING AS INCLINEATED AND DEFINED IN THE BECLARATION RECORDER AS COCUMENT DEFINE 21691643, AS ANDROND, IN THE SOUTHWERE 1/4 ON SUCCEDENT 12, TOURSELF 33 MORENT. BANKE 14, REFT OF THE WITH PRINCIPAL HERIDIAN, IN COCK COUNTY, ILLINGS.





STATE: IL

フロフロもとて

COUNTY: COOK

EXHIBIT "A"

LOAN #1: 1500040017921

- LOAN #2: 99779115775

MORTGAGOR/TRUSTOR: BALWINDER SINGH, A MARRIED FERSON, MARRIED TO BALVIR SINGH

MORTGAGEE/BENEFICARY: AVONDALE FEDERAL SAVINGS BANK

DATE OF MORTGAGE/DEED OF TRUST: 9/11/95

AMOUNT: \$31,400.59

ECORDED: DATE

9/18/95

INSTRUMENT # 95625385

070682

 \leq

PROPERTY ADDRESS: 7121 W. 71ST PL., BRIDGEVEEW, IL 60:55

PARCEL/PERMANMENT TAX ID #: 19-7 192-096

LEGAL DESCRIPTION (1 of 1):

LOT 84 IN FRAME DELAGACE'S 71ST STREET FLORIDEDS, MENG A SUBDIVISION OF THAT PART OF THE WAST 1/2 OF THE NORMOUT 1/4 OF SUCTION 38, '(ONNEEDS 38 MONTH, RANGE 13, ELST OF THE TIME PRIMEISAL MERCELAS, LITING EAST OF THE HAST LINE OF SETLECHD RIGHT OF WAY, IN COOR COUSTY, ILLINGIS.

